NILU:TR 05/2006REFERENCE:O-103045DATE:APRIL 2006ISBN:82-425-1746-0

# ESA Campaign Database (CDB) User Manual

Aasmund Fahre Vik, Terje Krognes, Sam-Erik Walker, Sjur Bjørndalsæter, Christoffer Stoll, Trygve Bårde, Roland Paltiel and Bjørn Gloslie

### Preface

The ESA Cal/Val database was developed and implemented at NILU to provide ENVISAT scientist with a common framework and repository for exchange of correlative data, mainly from ground based measurements. The experience from this activity led to a new ESA initiative to develop a more general database, the ESA Campaign Database (CDB). This system is a generalisation and further development of the Cal/Val system used for some ENVISAT calibration and validation campaigns. We have tried to keep the differences to a minimum, to make the transition easy for the user community of the original system. The CDB includes all data and metadata definitions from the previous Cal/Val data centre, but is able to handle data from all ESA campaigns. It is a system for storing and indexing complex data sets from a multitude of sciences, and is no longer a database for correlative data only. Addition of new functionality or redesign of existing components will be an evolutionary process in co-operation with ESA and user representatives. The first step in this process was to accommodate data from 3 pilot campaigns, ESAG02, LARA and DAISEX. Later on, data from several other ESA sponsored campaigns such as SPARC, SEN2FLEX and BACCHUS has been added. The data centre has furthermore been used as a repository for older data sets from the EMAC campaigns of the early nineties.

## Contents

				Page
Pre	eface	••••••		1
1.	Intro	duction.		5
2.	Desci	ription of	f CDB	5
	2.1.	-	tion of metadata	
	2.2.	Descrip	tion of database architecture	7
		2.2.1	System components	7
		2.2.2	Detailed system description	7
	2.3.	Main di	ifferences between the CDB and the Envisat Cal/Val	
		system		11
3.	Reco	mmenda	tions for optimal use of the database	12
	3.1.		ers	
	3.2.	Data su	bmitters	13
		3.2.1	User account	14
		3.2.2	File formatting	14
		3.2.3	Data file content	14
		3.2.4	Data file upload	15
		3.2.5	How to use the Project Internal Pages	15
	3.3.	Campai	ign data managers	16
		3.3.1	Objectives of CDB	16
		3.3.2	General archiving strategy	17
		3.3.3	Campaign archiving strategy	17
		3.3.4	Example campaigns	
		3.3.5	How to create a data template	
		3.3.6	Organising information and documentation	
Ap	pendix		data guidelines for the ESA Campaign Data Base	
		(CDB	8)	

### ESA Campaign Database (CDB) User Manual

#### 1. Introduction

The current document is meant as an introduction to new users of the ESA Campaign Database (CDB). It gives a brief description to CDB, on how the system is built up, how metadata are described, and what functionality that is provided to the users. It furthermore provides users of CDB data a description on how to use the centre. Finally a detailed description of the CDB metadata definitions is given as an appendix.

The ESA Campaign Database is available at <u>http://nadir.nilu.no/cdb</u>. A user account is required to enter the restricted part of the data centre. The account is personal and will give a user access to data from one or more campaigns. A user registered as data submitter (DS) is allowed to upload data for one or more campaigns and sub-projects, and can browse and download data from other users under the same campaigns. To become a user of CDB you need to sign a data protocol and be registered in the system metadata. Please contact NILU to get this protocol form or download it from the CDB web pages (open area).

In addition to the information and help provided in this document, users of the data centre are encouraged to use the help-desk provided by NILU. The institute has several trained technical and scientific persons ready to assists the users of CDB with any kind of problem. Please feel free to contact the NILU CDB team:

Email:	calvalteam@nilu.no
Fax:	+47 63 89 80 50
Tlf:	+47 63 89 80 00

In case you wish to call us, please ask the switchboard for any of the authors of this document.

#### 2. Description of CDB

#### 2.1. Description of metadata

Metadata are in fact data about data. They provide the information that the datauser needs in order to understand the actual data. For an atmospheric observation, the data can be a series of numbers that does not make sense unless you provide the metadata on what the numbers represent. Typical metadata in this case would be time and location of the measurement, what parameter is measured, what is the uncertainty in the measurement, who did the measurement, what unit is used, etc.

In the ESA project on calibration and validation of ENVISAT (Cal/Val), a comprehensive effort was put down into developing a structure for defining such metadata. The structure was based on previous developments at NILU, mainly through the experiences gained from the EMEP database that has been operative since 1979. The structure for the Cal/Val database specifies all the metadata parameters that are needed for each data file. Table 1 shows the complete list of

metadata parameters used in HDF files at the ENVISAT Cal/Val data centre. The structure is very flexible and is designed to store most types of measurements. The first entry in the table is in fact 12 different parameters that are used to identify the owners of the file. The Variable description and Visualisation attributes must be separately declared for each variable, while the other attributes only occurs once in the file. The metadata system is described in more detail in the Appendix A of this document.

Originator Attributes
PI, DO, DS with NAME, AFFILATION, ADDRESS and EMAIL
Dataset Attributes
DATA_DESCRIPTION
DATA_DISCIPLINE
DATA_GROUP
DATA_LOCATION
DATA_SOURCE
DATA_TYPE
DATA_VARIABLES
DATA_START_DATE
DATA_START_DATE
DATA_NODIFICATIONS
DATA_CAVEATS DATA RULES OF USE
DATA_ACKNOWLEDGEMENT
Pile Addult adda
File Attributes
FILE_NAME
FILE_GENERATION_DATE
FILE_ACCESS
FILE_PROJECT_ID
FILE_ASSOCIATION
FILE_META_VERSION
Variable Description Attributes
VAR_NAME
VAR DESCRIPTION
VAR NOTES
VAR DIMENSION
VAR SIZE
VAR DEPEND
VAR DATA TYPE
VAR_UNITS
VAR SI CONVERSION
VAR_SI_CONVERSION
VAR_VALID_MIN
VAR_VALID_WAX
VAR_AVG_TYPE
VAR_FILL_VALUE
Martal I. Marcalla dan Attali atas
Variable Visualisation Attributes
VIS_LABEL
VIS_FORMAT
VIS_PLOT_TYPE
VIS_SCALE_TYPE
VIS_SCALE_MIN
VIS_SCALE_MAX

Table 1: Metadata parameters used in the CDB database.

In addition to this structure, most metadata parameters are associated with a separate list of legal values that must be used to describe the observation. This makes it easier to store similar or related types of observations in a comparable manner. As an example, a variable containing ozone should be named O3.CONCENTRATION, and not ozone, ozone\_concentration, etc. Only the legal values of metadata will be accepted by the database.

CDB builds on the efforts laid down in the Cal/Val project and reuse the same lists of legal parameters. However, new entries to these lists have been provided in order to cope with the different requirements and scope of CDB. This work is continuing as new campaigns are using the data centre. Because of this, a section of continuously updated values of the various metadata parameters are provided on the database web-interface. The lists of legal values found in appendix A of this document may therefore become outdated after some months. It is therefore advices to check the web pages (and the table.dat file that is explained later) first before requesting a change or addition to the metadata parameters.

#### 2.2. Description of database architecture

NILU has designed and implemented a system for organizing ground based measurement data, and for retrieval of the same data by scientists that perform comparisons with measurements from the ENVISAT satellite. The work has been performed in close co-operation with ESA and with representatives of the user community. The system is complex since it entails co-operation between wide spread scientific communities that have separate and different cultures and methods. In the ESA ENVISAT Calibration/Validation effort the measurements of stratosphere physicists, modellers and mathematicians, marine biologists, and space scientists needed to be described within one common frame of reference. As the system evolved through a generalisation process into CDB, an even larger user community had to be incorporated. The system that handles this task is described in the following.

#### 2.2.1 System components

ESA selected the HDF 4.1r3 file format for the file exchange, based on the established use of this format within ESA and some of the user groups. Main software tools have been developed in FORTRAN, IDL, CF (Cold Fusion), SQL and UNIX shell-scripts. The system uses Red Hat Linux, Apache web-server with CF server-side scripting, and a MySQL database.

Through extensive co-operation with the ESA project Officials Rob Koopman, Jolyon Martin and Remo Bianchi, the system design has been extended and adapted according to the CDB user requirements. Luis Alonso and Luis Gomez-Chova have been of particular help with defining the user requirements.

#### 2.2.2 Detailed system description

The system components are here described in a logical order when we follow a data file as it passes from the originator into the storage and forward to an end user. Figure 1 shows a schematic diagram of how the various components are connected.

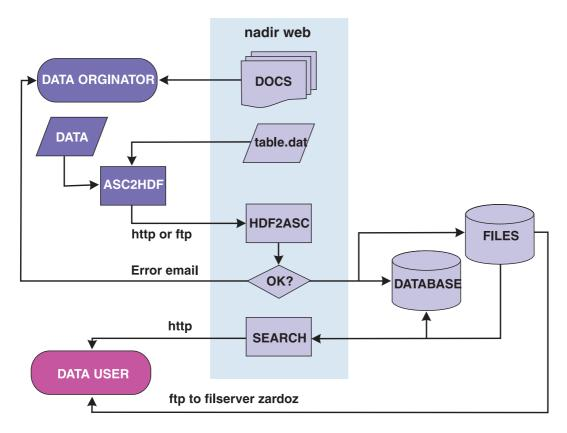


Figure 1: Schematic diagram of data flow from data originator (dark purple modules) to file collection and index database and back to data user (pink module).

The DS (Data Submitter) needs to sign a data protocol and be registered in the system metadata. This allows the user access to the CDB web site, and is also used to give permission to upload data for one or more campaigns and sub-projects (AO's) if requested.

At the CDB website (<u>http://nadir.nilu.no/cdb/restricted/</u>) the user will find a database manual (this document), file templates and other documents that help with formatting original data into an HDF file. A software tool named ASC2HDF is available for Windows, Linux, Solaris and HPUX users. This tool accepts data and metadata in two simple text files, and will generate an HDF file after extensively testing the input. A special Excel tool has been developed that allows users to save data directly from the spreadsheet into a correctly formatted HDF file. Both the ASC2HDF program and the Excel tool that work on top of ASC2HDF are described in separate user manuals, also available at the CDB website. One important input file is the so-called table.dat, which contains up-to-date information on all legal values in each metadata field. Whenever metadata are updated at the central site, a new version of table.dat is posted on the web.

When the HDF file has been successfully tested at the local site, it may be uploaded to the CDB site by ftp (/nadir/esa/incoming), or through a web upload page (http://nadir.nilu.no/cdb/restricted/index.cfm?fa=upload.main). A set of UNIX shell scripts is started every 5 minutes. These scripts check for new files in the incoming directory, and process each file by launching a FORTRAN program

named HDF2ASC, which fetches its business rules and allowed metadata values from the same table.dat file that is published for local use by the data suppliers.

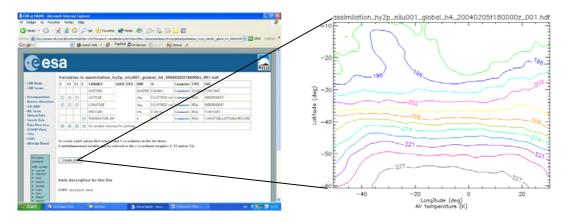
Even files that have been successfully tested by the originator, may be rejected at NILU, mostly due to inconsistencies in the file name (which reflects a subset of the metadata content), or due to duplicate file names or out-of-sequence version numbers. If the data supplier is not accredited for the campaign or sub-project listed in the file, the file will also be rejected. An error report will automatically be emailed to the data supplier and the owner of the logon name that was used, and the file will be moved to a hidden directory.

If all checks out correctly, the received HDF file will be moved to a storage file tree starting at /nadir/esa/data/, and the file name, upload details and central metadata elements are stored in an index database. The system enforces consistent naming of variables and other metadata elements, and consistent spelling of names for people, organisations and sites.

The index database contains the official list of allowed metadata values in the CDB HDF data files, in addition to logs of uploaded/downloaded files, an overview of metadata contents, and the variable list of all accepted HDF data files. All this information is available to dynamic web pages at the web site. The main end-user tools on this site are the pages for data search (http://nadir.nilu.no/cdb/restricted/index.cfm?fa=search.main) which allows the user to sort through the data files with advanced criteria selections. Filtering by data supplier, project, location, data source, data type, component and other metadata elements is supported. Data files may also be filtered by a "4-D box algorithm" (any file with data relevant for a given geographical area, altitude/ depth-range and time-frame). Furthermore, files can be filtered by submission date and update status.

All data files that match the search criteria are listed in a new web page, with links to HDF data file download, to comments, and to a variable list. In the variable list page the user may select variables and generate an on-line plot. In the file list the user may also select multiple files for download as a tar-ball. The user may save the search criteria in the index database for convenient re-use at a later time. Metadata content in various files can be browsed on-line and plots can be generated to visualise data content. An example of this is shown in Figure 2.

In addition to the described search interface a graphic interface showing the geographical location of the data may be used for searching. This is a webpage with a Macromedia Flash MX application showing a world map with information on geo-location. The map works in two modes, the Station and the Trajectory mode, and the user may zoom into the map to study details. The station mode displays data where geo-location is constant within a data file and the trajectory mode displays data where geo-location varies over time, but is constant for each time step in the file. The trajectory mode furthermore displays the altitude of the location by a colour scheme. A user may retrieve data by clicking on a dot (in the station mode) or on a trajectory. Within the flash-application a filter-tool with drop-down menus similar to those of the already described text-based search interface is available, and the user may chose one or several parameters. The map in the background will automatically be updated when the user chooses a value for one of the parameters and dots or trajectories not matching the chosen values will vanish. This allows the user to differentiate between all available data files and the user will see the location of all data files before he/she press the "Get file(s)" button at the bottom of the filter. It is also possible to click on any of the remaining dots/trajectories to retrieve data from only that parcel or location. A screen shot of the mapping tool is shown in Figure 3.



*Figure 2: A screenshot from the CDB web pages. Metadata on variables can be browsed on-line, and data may be visualised through built-in plotting routines.* 

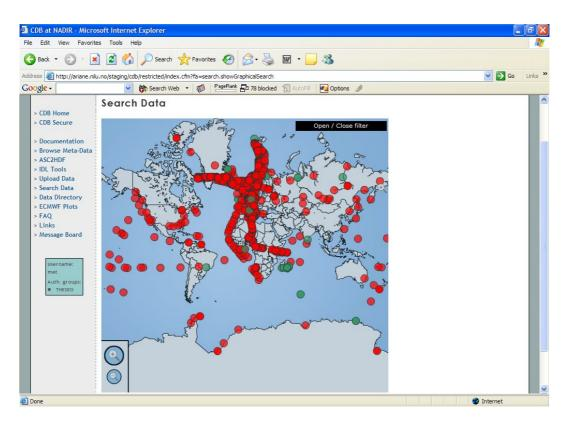


Figure 3: Screenshot of the mapping tool in the station mode. The user sees the location of all files in the database, but will only have access to those marked with green.

Through the construction of the ENVISAT Cal/Val data centre, the possibility of storing data from several different campaigns was considered. The system was therefore designed to archive files from multiple campaigns, and each file is therefore associated with a FILE\_ACCESS parameter that declares which campaigns have access to the file. When the web interface decides whether a user should get a match on the file in a search, the FILE\_ACCESS variables are used. This functionality was crucial to the generalisation of the data centre into CDB, where several campaigns are included, and cross-linking and shared ownership of data between different projects is likely to occur. The CDB web pages show which campaigns you have been given access to in a box in the lower left corner.

Users that have an IDL license may download IDL scripts for HDF data file formatting (excluding the detailed error checking available in the FORTRAN version) and for plotting of data sets from HDF files (http://nadir.nilu.no/cdb/restricted/index.cfm?fa=secure.idltools).

Users that have signed an additional protocol for access to ECMWF data will find pre-computed T106 ASCII extractions and plots for the last 30 days, as well as plots of isentropic and isobaric forecasts. There is an on-line tool for extracting T106 data into HDF files. There is also an on-line facility for plotting 10-day back trajectories (based on data calculated at DMI by Dr. B. Knudsen). All ECMWF products are available through a web interface (http://nadir.nilu.no/ecmwf). These met- products are mainly adapted to the stratospheric research community, but other data may be made available on users request and agreement with ESA. Please contact NILU to get this protocol.

A new feature of CDB was the implementation of Project Internal Pages (PIP), where users may share campaign specific information through a web-portal. The PIP is available at <u>http://www.nilu.no/pip</u> and contains sections for documents, a link archive, contact information, an image gallery and a discussion board. A user account is also needed to access these pages. Usage of the system is described in section 3.3.6.

#### 2.3. Main differences between the CDB and the Envisat Cal/Val system

The two systems are in fact just one system that currently has separate web interfaces. The Envisat Cal/Val web pages are still maintained and kept operational to avoid unnecessary changes for existing users. Both the Cal/Val and the CDB web portals therefore use the same file processing system, data tree and index database. CDB therefore contains all the Envisat Cal/Val data and the CDB web portal has all the same functionality as the other service, but new additions and modifications have been made. These are generally not visible from the Cal/Val pages.

The main difference between the two web portals and also the main reason for creating a new web interface is that CDB is able to store a multitude of campaign datasets from a variety of scientific disciplines. The Envisat Cal/Val effort is one such campaign. In addition to this, there were needs for developing additional functionality for CDB that was not needed for the Envisat Cal/Val campaign. In addition to the previously described Excel tool for creation of HDF files this includes implementation of quick-looks and storage of image data. This allows

upload and archiving of any types of images (i.e. any type of file in any file format) to the data centre. It is also possible to upload thumbnail image or quicklooks and associate this with a large image or HDF file. Both the upload of quicklooks and large image files (or other files) is done through the web-portal at the upload pages. To upload a non-HDF file the users needs to enter all metadata manually in a web form since the system is not able to extract this automatically. Quick-looks may be uploaded and associated to any file (both HDF and non-HDF files) that the specific user has uploaded before. Quick-looks and non-HDF data files are stored in directories separate from the HDF file-tree.

#### 3. Recommendations for optimal use of the database

The previous chapter mainly dealt with what the data centre contains and how it works. The current chapter is an introduction on how to use the database and how to approach the various aspects of data handling. The amount of information you need to get started using the data from the centre is minor, while a data manager of a campaign needs to know the system in detail before he/she can start using it. To avoid overloading users with unnecessary information, we therefore divide our users into three categories: Data users, data submitters and campaign data managers. The following three sections is an introduction to the CDB with specific hints and information for each of these user groups.

#### 3.1. Data users

As mentioned in chapter 1, a personal user-account is required to access the data centre. Such an account can be obtained by filling out the CDB data protocol. Here you may also specify which campaigns you need access for. ESA may, if necessary, approve requests for access to other campaigns than a user participates in. Once you have received your personal user-name and password, you may enter the restricted area on the CDB web pages. The URL of these pages and how they are linked with the data repository is described in chapter 2.

Data are organised in files and values are not stored in the index database. Whenever you want to retrieve a specific dataset, you will have to do this from a data file. The index database is only used to organise these data files, and makes it possible to search for data through the "search data" pages described in Section 2.2.2. The text-based search interface incorporates much of the metadata structure of Table 1 (Section 2.1) and allows the user to select data according to data location, campaign, sub-project (AO), name of persons involved in the measurement, instrument name (data source), data variables, etc. The drop-down menus of the web page are generated on the basis of what is actually stored in the database. As is mentioned on the page, it is not always possible to combine several selection criteria, and some searches may result in no matching files. This is obvious in the graphical search interface where all dots or trajectories disappears when a users selects impossible combinations. Finally, it is possible to limit the text-based search in time and space through selection of a 4-dimensional boundary box. This is not possible in the graphical search interface, but the may click directly on a dot or trajectory to get matching data from that specific station or flight-track.

A successful search will return a list of data files matching the selected criteria, and it is possible to download a single file by simply clicking on the file name. It is also possible to download all files in a zipped tar-ball. In addition to file download, the user may view file content on-line by clicking on the "variables" link to the left of the file-name. This will give the user an overview of which data variables the file contains including possible comments made for each variable. This web page also provides on-line visualisation of the data content, and the user may select values for x and y-axis to get an overview of what the file contains. It is furthermore possible to create plots with two y-variables on one x-axis and 2D, 3D or 4D variables may be visualised by selecting the z-axis. In the latter case, it is necessary to make sure you select the correct x and y-axis in order to get a sensible plot. This could be seen from the right-most column where variable dependencies are displayed.

If you choose to download files, you will need a special tool or program to read the data. As mentioned in Section 2.2, the files are archived in HDF 4.1r3 (Hierarchical Data Format), which is a binary format that allows storage of data in a structure similar to a directory tree. For the CDB, a strict implementation of the HDF format is used and files must be formatted according to the metadata guidelines as described in Section 2.1 and Appendix A. Up-to-date lists of legal values for the various parameters are furthermore available through the web portal. File and variables names are generally self-explanatory, and it is not necessary to know all the details of the metadata definitions to understand the file content. To read the file, it has become common within the scientific community to use the IDL or NOESYS software, both by RSI (http://www.rsinc.com). Another solution is to simply use the basic ncdump program that comes with the HDF libraries and that are available for several platforms through the HDF home page (http://hdf.ncsa.uiuc.edu/release4/obtain.html). This will generate text output that can be viewed directly. A simple search on the internet for an hdf browser will also provide you with a list of freeware programs, but the quality of these are not know to NILU.

As explained in section 2.2.2 CDB also allows upload of non-HDF files through the web portal. The format, data and parameter content and geolocation of these files are stored in the database and available for each file through the "variables" link in the file-list (list of files returned by the file-search pages).

As a data user it is important that you contact either NILU, if you have problems using the data centre, or any of the persons mentioned in the data files (PI, DO or DS) if you have any questions regarding specific data.

#### **3.2.** Data submitters

The data submitter (DS) is the person responsible for formatting of HDF files and upload of data to the data centre. This person should preferably be someone with a scientific knowledge of the data and is commonly the same person who performs post processing of measurements or numerical simulations. The DS has to know how to use the data centre, as explained in the previous section, but additional information is needed in order to start formatting of data files.

#### 3.2.1 User account

As for the data user, the DS needs an account at the CDB in order to log in through the password protected web area. Furthermore, he/she needs to be assigned to a specific sub-project under the campaign in order to upload data files successfully. In the ENVISAT Cal/Val activity, these sub-projects were named AOs (AOID158, AOID320, etc.). For other campaigns we are currently also using the organisation acronym name of the DS involved as name of the sub-project. A DS will thereby only be able to upload files that are owned by his/her organisation. Upload rights for data owned by other organisations may be arranged if this is practical, and there is no technical limit to the number or sub-projects one user may have upload right for.

#### 3.2.2 File formatting

Before the DS starts creating HDF files, it is important to contact the campaign data manager (if this is another person) to define what data that are to be archived. A guide for data managers is given in a later section (3.3). The data manager will be responsible for working out a strategy for data archiving together with NILU and should define data templates that tell the DS how to organise the data files. These templates will contain information on what parameters that should be reported in the files, how long should a timeseries be, what temporal and spatial resolution shall be used, etc. As an example, the data from the LaRA campaign (Coincidental airborne laser and Radar altimetry over ice-sheets and sea-ice) contains simultaneous measurements from two airborne instruments. In theory, it is possible to put nearly all the data into one huge HDF file, but this is not optimal for future use of the data. Instead it was decided to split the data into many smaller files with one instrument and a limited series of measurements per file. This makes it easy to search for the measurements of interest and the data are much easier to handle.

The safest way to create an HDF file is by using the ASC2HDF program developed by NILU. This is available for windows and various UNIX-based platforms and can be downloaded from the restricted area of the CDB web portal. The program takes two ASCII files as input, one data and one metadata file, and formats an HDF file according to the guidelines described in Section 2.1 The program comes as a package with precompiled binaries, documentation, example files and Fortran source code. The latter makes it possible to incorporate file formatting directly into existing user side programs. The main advantage with ASC2HDF is that you are always sure that the file is formatted correctly. It is possible to write your own HDF-converter, but it may be difficult to get everything correct and according to the strictly implemented guidelines. NILU also provides a simpler HDF formatting program for users that have a personal IDL license installed. This is called IDL2HDF and does much of the same as ASC2HDF, but it does not have the same extensive tests for data integrity. Both ASC2HDF and IDL2HDF are found on the restricted area of the CDB web portal. Detailed documentation/user manuals are also found on these pages.

#### 3.2.3 Data file content

With the file formatting tool installed at the users computer, there is normally still a barrier to overcome before files can be produced routinely. It is advisable to study the ASC2HDF manual and to look at the example files to get an idea on how to use the program. Once the technical problem is solved, one has to consider exactly how the variables should be expressed in the file, i.e. which variables should be independent and which should be dependant. This is where the importance of a proper template comes in. When in doubt, please contact NILU and we will try to sort out the problem. If you have access to the CDB, you might also want to search for related data sets there to give you a start.

Through the CDB effort, NILU will be responsible for controlling the scientific content of incoming data. Even though the system for uploading of files to the database performs an automatic check on the data, there is always a risk that the uploaded files contain errors beyond simple formatting issues. An example is erroneous use of scales, e.g. using MPa instead of mPa when reporting pressure. Such errors will not be detected automatically, but should be caught by the scientists operating the database. When in doubt about formatting of files, please contact the NILU staff for assistance.

#### 3.2.4 Data file upload

When the HDF file has been successfully tested at the local site by ASC2HDF, it may be uploaded to the CDB site (/nadir/esa/incoming) by ftp, or through a web upload page. A set of UNIX shell scripts is started every 5 minutes. These scripts check for new files in the incoming directory, and process each file by launching a FORTRAN program named HDF2ASC. The program verifies data and metadata according to the predefined rules in the table.dat - the same file that was used by ASC2HDF.

Even files that have been successfully tested by the originator, may be rejected at NILU, mostly due to inconsistencies in the file name (which reflects a subset of the metadata content), or due to duplicate file names or out-of-sequence version numbers. If the data supplier is not accredited for the project listed in the file, the file will also be rejected. An error report will automatically be emailed to the data supplier and the owner of the logon name that was used, and the file will be moved to a hidden directory.

If all checks out correctly, the received HDF file will be moved to a storage file tree starting at /nadir/esa/data, and the file name, upload details and central metadata elements are stored in an index database. The system enforces consistent naming of variables and other metadata elements, and consistent spelling of names for people, organisations and sites.

#### 3.2.5 How to use the Project Internal Pages

Documentation of data is essential to obtain maximum reuse of data after the campaign is finished. For this purpose, we recommend the data submitters to report as much metadata as possible in the actual data files. The structure of Table 1 (Section 2.1) offers plenty of possibilities to report both general file metadata and specific information on each variable. Secondly, it is important also to store an overview and any additional information of the campaign data in the Project Internal Pages (PIP).

The PIP will be set up by the campaign data manager together with NILU, and will typically contain a section for documentation connected to the campaign. The PIP is located at http://www.nilu.no/pip, and a user-name and password is required to access this area. This system is physically located on a different server than the geophysical database, and the two systems do currently not share a password database. Normally, the PIP is accessed with a user-name and password that is common to all member of a specific campaign. The campaign data manager will arrange the "documents" section of the PIP into sub-folder as needed, and all the campaign member will be able to upload any type of files through this system. In addition to documents, the PIP is a natural place to put contact information and links to external key resources on the Internet. A discussion board is available and an image gallery allows users to upload pictures, plots, maps, etc. to the web pages. Please note that the user-side web browser may limit the possibility of displaying special graphic files. Files of the type gif, jpg, tiff, png, etc. are normally displayed properly in most web browsers. Users are encouraged to use the PIP before, during and after the campaign.

#### 3.3. Campaign data managers

The campaign data manager is commonly someone working closely with the scientific campaign coordinator and will thereby have the general overview of all the data collected through the campaign or project. The main task of the data manager is to set down guidelines for reporting of data so that the data submitters know what data that should be archived and how to format their files. The campaign data managers furthermore needs to look beyond the scope of their campaign and try to see how archiving of the campaign data fit in with the objectives of CDB.

#### 3.3.1 Objectives of CDB

The campaign database shall provide an online information system that supports users in managing and exploiting campaign datasets for Earth Observation missions and applications. In a more future perspective the overall aim is to provide a data centre that handles Cal/Val data, satellite data and campaign data in an integrated way. This type of integration will provide an add-on value to all types of measurements, as the data centre becomes a one-stop source to look for data. The centre will in this way increase the dissemination potential for all classes of data. The database is built with a strict quality control of incoming data and options for individual file-formatting is very limited. Using the same principles also for non Cal/Val data, will simplify the use of multi disciplinary data since all files are part of the same uniform data set.

CDB aims to increase the use of geophysical data after a campaign is completed. Measurements are made available for other scientists (only after permission is given from original PI) and data are no longer sent to rest in the drawer of a scientist desk. CDB provides the final archive for the data. Another advantage with using the CDB is the possibility of sharing data within the campaign consortium – both during the campaign and in the analysing phase.

#### 3.3.2 General archiving strategy

The metadata guidelines (Appendix A) define rules for what names and values that can be inserted in a data file. Apart from this, it provides no rules for how the data structure should be defined in a file. As an example, for ozone sondes it is possible to store the ozone concentration (mPa) as a function of altitude, total pressure, time after launch, etc. A template provides the data submitter, i.e. the person responsible for creation and upload of data files, with a guideline for how he or she should define independent and dependent variables and which of these it is necessary to include. An archiving strategy is implemented in order to keep the different templates compatible, so that there is a uniform way of archiving data from different measurements and platforms. This allows for easier comparisons of different observations.

In the ENVISAT Cal/Val activity the data centre was used to store correlative data, later to be used by scientists involved in calibration and validation of some of the satellite instruments. There were clear goals for how the data should be used and a strategy for archiving data was defined based on these. This strategy advised campaign PIs to perform measurements in conjunction with a satellite overpass, and to collect data using a variety of instruments and techniques. This made it possible to assess the various geophysical parameters and to provide an estimate of their uncertainties. It was furthermore important to present the data in a form that was easy to compare against measurements from the satellite instruments. Recommendations for how data should be stored for various instruments were given and these were implemented in a series of templates. These templates are available at the CDB web portal.

#### 3.3.3 Campaign archiving strategy

Before a campaign is performed, the PIs or campaign manager have clear goals for what they want to achieve with the measurements. For the ESA campaigns to be stored at CDB, it is necessary to keep these goals in mind when data are to be converted into HDF files and stored at the data centre. It is furthermore important to keep in mind that CDB is a database for several campaigns, and data from one campaign could be used by other campaigns (please note that data are not automatically shared between campaigns, and that sharing of data only occurs after an agreement with ESA and campaign managers). Such reuse of data may justify upload of more or other types of data. It should also be emphasised that CDB is mainly a geophysical database. All data-files to be converted to HDF and uploaded to the DB must have a specific geo-location and time reference. Auxiliary data may only be uploaded to the PIP and can normally not be shared among different campaigns.

There is also a question regarding the level of data to be archived. The only requirement regarding presence of variables in the CDB data files is that they must contain a time and geo-reference. Data must therefore be of level 1 or higher. A measurement campaign normally includes further processing of data into physical values such as ice thickness, gas concentration, vegetation index, etc. When reporting data to CDB, the data manager must again consider the purpose of the campaign and choose what levels of data that should be archived.

Sometimes, it is beneficial to store all campaign data products, on all available levels. This will allow for future reprocessing of data sets.

#### 3.3.4 Example campaigns

In the first phase of CDB, three additional campaigns (DAISEX, LaRA and ESAG02) were analysed and data were uploaded to the data centre. Together with the ENVISAT Cal/Val activity these three campaigns represent the kind of data that are to be archived in the campaign database. The main focus and archiving issues of these campaigns are discussed in the following. Even though the three campaigns and the ENVISAT Cal/Val campaign represent typical CDB data, it is expected that future campaigns might require additional treatment and that the following archiving guidelines do not apply to all users of CDB.

#### **DAISEX** – remote sensing of geo/biophysical parameters

As stated on the DAISEX homepage: "The main scientific objective of the DAISEX campaigns was to demonstrate the feasibility of quantitatively retrieving geo/biophysical variables by accounting for atmospheric effects while at the same time analysing the data for possible additional information on directional anisotropy". The geo/biophysical parameters were measured with a range of different airborne instruments and in-situ air and ground-based measurements (soil-properties, vegetation indices, etc.) were performed in parallel to provide values for validation and atmospheric corrections. In DAISEX, the essential data are those obtained from the airborne measurements, but all data needed to be uploaded to the database. In this way, both the main and correlative data were stored in the same repository. As stated in the previous section, it is possible to store both level 1 data (spectral data) from the airborne sensors in the database, but also higher-level products such as Leaf Area Index (LAI), surface temperatures, etc. In DAISEX, the development of new methods and algorithms for earth observations was the essential goal, and the actual data that was recorded, was of less importance. Still it was considered favourable to store also the raw data in order to make future improvements of algorithms and reprocessing possible. The archiving strategy for DAISEX was therefore to store level 1 and level 2 data from the airborne sensors together with correlative ground-based data. An example on how to format such data in a CDB HDF file is given in Section 3.3.5.

# **ESAG02** – Airborne gravity measurements and Lidar and laser altimetry over sea-ice

ESAG02 was somewhat similar to DAISEX in the way that the campaign included airborne sensors that were validated against ground-based measurements. Again, it was necessary to store both airborne and correlative of data. The objectives of ESAG02 were twofold: To acquire high-accuracy airborne gravity measurements of the Arctic Ocean and to acquire scanning laser ranging (Lidar) data and profiling laser altimetry over the sea-ice north of Greenland. Both objectives were furthermore in support of the ESA GOCE and CryoSat missions respectively. The objectives of ESAG02 were the essential part of the project, and were not undertaken to demonstrate, develop or validate new methods. For ESAG02 data it was therefore advisable that data were only uploaded to CDB after the cross-

validation between ground-based and airborne measurements had taken place. Data were then structured as gravity and ice elevation (lidar + laser altimetry data) in separate files, both types represented as a function of location and time of the measurement (please note that one file may contain references to several time and locations). Metadata such as altitude/attitude/pitch/roll/etc. of the aircraft were included in the files. Gravity and ice elevation data were expected used by different groups, and it was decided to separate the two data streams into different files.

# LaRA – Coincidental airborne laser and Radar altimetry over ice-sheets and sea-ice

The LaRA campaign had a main objective to compare height estimates from coincidental airborne laser and Radar measurements. As for the DAISEX campaign, the actual data, i.e. the measurements of the aircraft cruising altitude, was not the essential results of the project. For LaRA data we therefore proposed to archive the retrieved data from the various instruments as different streams in separate files. Since this was an inter-comparison campaign, the low-level products were probably the most interesting and these were archived to be used for later analyses. The actual altitude and position of the aircraft during the flight (high level product) were probably of less interest, but could also have been reported along with the individual measurements. The Radar level 1b products seemed ideal for storage in the CDB, but the metadata had to be added. This procedure is described in the next section (Section 3.3.5).

#### 3.3.5 How to create a data template

The campaign archiving strategy will provide the data submitters with a clear idea of what they should archive in CDB, but templates should be deduced for each type of data to specify exactly how data should be formatted. The CDB web pages contains references to several templates that were made for the ENVISAT Cal/Val effort, and these templates can be seen as guidelines to how new data should be stored. For the generalisation of the database, the data from the three demonstration campaigns were analysed in details. Below is a resume of this process from the study of LaRA data, showing how raw data in a special campaign format can be reprocessed and stored in CDB HDF files.

The LaRA level 1b Radar data were organised in files with alternating sequences of Data headers and corresponding Waveform data. The first 51 bytes of a sequence were allocated for the header and contained information on time, the aircraft position and attitude, Radar tracking range, tracking shift, receiver attenuation, samples per radar pulse (length) and the Doppler Bin Size. The number of samples per pulse was 512, 256, 128 or 64. As described below, this variation induced an additional difficulty in data formatting. The data array followed the header information and consisted of one real and one imaginary part. The size of the data array was 8 \* length (number of pulses) bytes.

In order to avoid storing each waveform in a separate HDF file, it was possible to store the data as a multidimensional array. We proposed to define DATETIME as the main independent variable, and let all other parameters be dependent on this. A problem arose when we used this approach, since we needed another time-

variable to represent the waveform (signal as a function of time). This timevariable was on a much smaller scale, and we proposed to solve this with the variable name SIGNAL.SAMPLE. This was an array containing either an index (1,2,3,4...n) or actual time expressed in seconds (or rather a fraction of seconds). We decided to use the index-approach since the time-steps were constant (constant sampling rate). The actual data were then stored in two variables that were dependent on both DATETIME and SIGNAL.SAMPLE. One variable was declared for the real and one for the imaginary part of the data. It was also possible to store these two 2D arrays into one 3D variable, but this solution would complicate the format.

Another problem with using the described approach was that the number of samples per waveform, i.e. the necessary length of the array SIGNAL.SAMPLE varied throughout a measurement series. In some cases there were 512 samples per waveform and only 64 in other cases. We decided to scale the array to the maximum sampling number in order to create a rectangular 2D matrix for the waveform data and to use missing values in cases where less samples had been used. The method is described in the example below.

To visualize the approach, lets say we have 5 waveforms with sampling numbers between 5 and 10. We just use increasing numbers as data to make it easier to trace them. Numbers in parenthesis indicate numbers of samples per wave form.

Wave 3 Wave 4	Datetime = 2 Datetime = 4 Datetime = 5	Data = 101, 102, 103, 104, 105, 106 Data = 107, 108, 109, 110, 111, 112, 113, 114 Data = 115, 116, 117, 118, 119 Data = 120, 121, 122, 123, 124, 125, 126, 127, Data = 130, 131, 132, 133, 134, 135, 136	(6) (8) (5) 128, 129 (10) (7)		
The DATETIME array will then be: [1,2,4,5,8]					

The SIGNAL.SAMPLE array will then be:

[1,2,3,4,5,6,7,8,9,10]

The maximum data value is 136 and the VAR\_FILL VALUE must then be -99999 (5 nines). See appendix A for rules on how to define the fill values (missing values).

The 2D data array will then be like the table below. Bold numbers are for the independent variables that define the axes of the array. Italic numbers are for the real data (including missing values).

	1	2	4	5	8
1	101	107	115	120	130
2	102	108	116	121	131
3	103	109	117	122	132
4	104	110	118	123	133
5	105	111	119	124	134
6	106	112	-99999	125	135
7	-99999	113	-99999	126	136
8	-99999	114	-99999	127	-99999
9	-99999	-99999	-99999	128	-99999
10	-99999	-99999	-99999	129	-99999

Such an array can be used to store both the real and the imaginary part of the data (need two variables containing such a 2D array). The drawback with the method is the unnecessary use of missing-values that take up extra space in the HDF file. To avoid this, the data can be stored in a 1D variable with one waveform trailing the previous one. This is similar to how the data were stored in the original LaRA Radar level 1b data (except that they had headers in between the data arrays. This approach would require less storage space, but the files will be more difficult to understand and the data user has to keep track on where one waveform begins and where it ends (like a tape-archive). For the LaRA data we therefore proposed to format the data more like a spreadsheet in a 2D structure like the one just described.

Regarding the actual implementation and storage of the data, a number of new variable names had to be decided on. Below is a list of all the variables that was necessary to include in the HDF file to properly archive the level 1b data. In addition to the ones below, one could also include error estimates of some data in separate variables, and it was naturally necessary to include the global metadata parameters. Variables in bold were necessary to add to the list of legal values for this formatting task.

Variable Name	Dependence	Unit	Comment
DATETIME	INDEPENDE	MJD2000	Replaced the entry for seconds of
	NT		the day in the current level 1b data
LATITUDE	DATETIME	Deg	
LONGITUDE	DATETIME	Deg	
VALID.PULSE	DATETIME	DIMENSI ONLESS	Flag – 0 or 1
ALTITUDE.INSTRUMENT	DATETIME	Meters	Simply named altitude in current level 1b data
ATTITUDE.PITCH	DATETIME	Deg	The pitch of the aircraft and receiver
ATTITUDE.ROLL	DATETIME	Deg	The roll of the aircraft and receiver
ATTITUDE.YAW	DATETIME	Deg	Replaced the entry named "Heading" in the current level 1b data, and described the flight direction of the aircraft
SIGNAL.RANGE	DATETIME	μs	The length of the tracking range
SIGNAL.DELAY	DATETIME	μs	The length of the tracking shift
SIGNAL.PULSE.LENGTH	DATETIME	μs	Pulse time length. Correlation between pulse length, zero delay and samples/waveform is given in the VAR_NOTES of this variable. This made a SIGNAL.ZERO.DELAY variable obsolete
SIGNAL.ATTENUATION	DATETIME	dB	Receiver setting – amplification/ damping. Value in Decibel. SI- conversion difficult.
DOP.BIN.SIZE	CONSTANT	Meter	Doppler bin size used in the FFT
	or dependent		algorithm.
	on DATETIME		

Variable Name	Dependence	Unit	Comment
SIGNAL.SAMPLE	INDEPENDE	DIMENSI	We need an independent 1D
	NT	ONLESS	variable with size equal to the
			maximum number of samples, as
			given by
			SIGNAL.PULSE.LENGTH.
SIGNAL.INTENSITY.REA	DATETIME,	DIMENSI	A 2D array containing one wave-
L	SIGNAL.SAM	ONLESS	form per datetime. Where the
	PLE		number of pulses is less than the
			maximum value, the
			VAR_FILL_VALUE (missing
			value) should be used
SIGNAL.INTENSITY.IMA	DATETIME,	DIMENSI	A 2D array containing one wave-
GINARY	SIGNAL.SAM	ONLESS	form per datetime. Where the
	PLE		number of pulses is less than the
			maximum value, the
			VAR_FILL_VALUE (missing
			value) should be used

In addition to the ones above, a series of constant variables describing the D2P Radar Characteristics could be included. This is, however, not normally done. The Radar is, however, not a traditional Radar altimeter and a special instrument name is used instead of ALTIMETER.RADAR. An example could be ALTIMETER.RADAR.D2P to indicate that this is Delay/Doppler Phasemonopulse Radar.

The above example is a brief explanation on how data sets are approached in order to create a data template. In addition to the information given above, the template should contain full metadata descriptions on all variables and a complete definition of all global metadata in the file. The examples found on the CDB web portal should be used as guidelines.

#### 3.3.6 Organising information and documentation

NILU will set up a campaign specific version of the Project Internal Pages (PIP) and will provide the campaign data manager with an administration account. This account will allow you to modify the PIP according to your needs. As a PIP administrator you should especially be aware of the following:

The administrator can create other user accounts for the PIP – both normal users and other administrators of the same campaign. Depending on the needs in the campaign, the administrator can choose to give each individual a separate account or everyone can use the same login and password. Please note that the user names and passwords used in the PIP has no connection to the login accounts used for the geophysical database. Creating a new user is done by following the link "Contact Info" from the main page, and then further by clicking on "New user". You create a new user by filling in all relevant information in the boxes and by clicking on the "Insert new user" button. White boxes must be filled in while the yellow ones are optional. The "Contact info" page will now be updated with the new user. The administrator can delete users or edit user information by clicking on the respective links to the right of the user names. The PIP has a module for archiving of documents, and this can be set up with any number of folders and sub folders, much similar to a directory tree structure. A PIP administrator can create new folders and sub folders and can also upload/download files to these. The administrator can also remove directories that are not needed anymore, e.g. any of the three pre-made directories in the documents section. A normal user can only upload/download files to existing folders and will not be able to create or remove directories.

The PIP administrator has the possibility to modify the text in the "Project information" and the "Message" boxes on the PIP main page. This is done by clicking on the corresponding links in the top right corner, and filling out new information in the boxes. Some formatting tools are available to ease creation of e.g. outlined text and hyperlinks. Please contact NILU if you need help with this.

# Appendix A

## Metadata guidelines for the ESA Campaign Data Base (CDB)

### Preface

The ESA Cal/Val database was developed and implemented at NILU to provide ENVISAT scientist with a common framework and repository for exchange of correlative data, mainly from ground based measurements. The experience from this activity led to a new ESA initiative to develop a more general database, the ESA Campaign Database (CDB). This system is a generalisation and further development of the Cal/Val system used for some ENVISAT calibration and validation campaigns. We have tried to keep the differences to a minimum, to make the transition easy for the user community of the original system. The CDB includes all data and metadata definitions from the previous Cal/Val data centre, but is able to handle data from all ESA campaigns. It is a system for storing and indexing complex data sets from a multitude of sciences, and is no longer a database for correlative data only. Addition of new functionality or redesign of existing components will be an evolutionary process in co-operation with ESA and user representatives. The first step in this process was the preparation to accommodate data from 3 pilot campaigns, ESAG02, LARA and DAISEX, and the system is currently used for various measurement campaigns sponsored by ESA.

For maximum compatibility and easy re-use of data, the rules should be common for all campaigns that use the system. Yet, specific project policies are often required. The objective of the CALVAL guideline document was to define specific metadata guidelines for the Validation Campaign of the European Space Agency's Envisat earth observation mission, in particular for the validation of the AATSR, GOMOS, MERIS, MIPAS and SCIAMACHY sensors. Particular rules were formulated for use by the Envisat Principal Investigators (PIs) Data Originators (DOs) and Data Submitters (DSs). The CDB campaigns may need more general guidelines, but conflict with the CALVAL rules are avoided any impact on existing users..

The current document implements the following highlighting:

The current document is based on the metadata guidelines document developed for the initial Envisat Cal/Val activity, Bojkov et al. (2002). Current metadata definitions and additions are, in agreement with ESA, created by NILU.

Norwegian Institute for Air Research

Terje Krognes terje.krognes@nilu.no Sam Erik Walker sam.erik.walker@nilu.no Aasmund Fahre Vik afv@nilu.no

## Contents

Pre	face	•••••		27
A1	Intro	duction		31
A2	Conce	epts		32
	A2.1	-	ogy	
	A2.2		sfer file structure	
	A2.3	Consider	ations	35
43	Form	atting issu	les	37
	A3.1	Characte	r set	37
	A3.2	Capitalis	ation	37
	A3.3	Numeric	Туре	37
	A3.4	Fill value		38
		A3.4.1	Numeric fill values	38
		A3.4.2	String fill values	38
	A3.5	Date form	nats	38
		A3.5.1	MJD2000	38
		A3.5.2	MJD2000 algorithm	39
		A3.5.3	DATETIME (ISO-8106)	40
44	Globa	al attribut	es	4(
	A4.1	Originato	or attributes	4
		A4.1.1	PI_NAME	41
		A4.1.2	PI_AFFILIATION	42
		A4.1.3	PI_ADDRESS	44
		A4.1.4	PI_EMAIL	
		A4.1.5	DO NAME	45
		A4.1.6	DO AFFILIATION	45
		A4.1.7	DO ADDRESS	
		A4.1.8	DO EMAIL	
		A4.1.9	DS NAME	
		A4.1.10	DS_AFFILIATION	
		A4.1.11	DS ADDRESS	
		A4.1.12	DS_EMAIL	
	A4.2		ttributes	
		A4.2.1	DATA_DESCRIPTION	
		A4.2.2	DATA DISCIPLINE	
		A4.2.3	DATA_GROUP	
		A4.2.4	DATA LOCATION	
		A4.2.5	DATA SOURCE	
		A4.2.6	DATA_TYPE	
		A4.2.7	DATA_VARIABLES	
		A4.2.8	DATA START DATE	
		A4.2.9	DATA_FILE_VERSION	
		A4.2.10	DATA_MODIFICATIONS	
		A4.2.11	DATA_MODIFICATIONS	
		A4.2.12	DATA_RULES_OF_USE	
		1 1 T.4.14		

		A4.2.13	DATA_ACKNOWLEDGEMENT	85
	A4.3	File attrib	utes	
		A4.3.1	FILE_NAME	
		A4.3.2	FILE_GENERATION_DATE	86
		A4.3.3	FILE_ACCESS	86
		A4.3.4	FILE_PROJECT_ID	
		A4.3.5	FILE_ASSOCIATION	
		A4.3.6	FILE_META_VERSION	88
A5	Varial	ble attribu	ıtes	88
	A5.1	Variable	description attributes	89
		A5.1.1	VAR_NAME	89
		A5.1.2	VAR_DESCRIPTION	89
		A5.1.3	VAR_NOTES	89
		A5.1.4	VAR_DIMENSION	89
		A5.1.5	VAR_SIZE	
		A5.1.6	VAR_DEPEND	
		A5.1.7	VAR_DATA_TYPE	
		A5.1.8	VAR_UNITS	
		A5.1.9	VAR_SI_CONVERSION	
		A5.1.10	VAR_VALID_MIN	
		A5.1.11	VAR_VALID_MAX	
		A5.1.12	VAR_MONOTONE	
		A5.1.13	VAR_AVG_TYPE	
		A5.1.14	VAR_FILL_VALUE	
	A5.2		visualisation attributes	
		A5.2.1	VIS_LABEL	
		A5.2.2	VIS_FORMAT	
		A5.2.3	VIS_PLOT_TYPE	
		A5.2.4	VIS_SCALE_TYPE	
		A5.2.5	VIS_SCALE_MIN	
		A5.2.6	VIS_SCALE_MAX	99
<b>A6</b>	Refere	ences		99

## Metadata guidelines for the ESA Campaign Data Base (CDB) Version April 5<sup>th</sup> 2006

#### A1 Introduction

Earth observation satellite campaigns are multidisciplinary, and generally combine selected datasets from satellite instruments with correlative groundbased data. Participants are spread around the globe, and work in different fields of science and in different organisations. This creates a large demand for electronic data exchange, and for indexing and retrieval of many different types of datasets. Common file formats are important tools for efficient indexing and retrieval, although the diversity of the data material is too large for one single file format. Common data definitions (naming conventions and definitions for data and metadata elements) are essential for such complex data exchange. The data definitions constitute a common language, which ensures that the indexing and search terms are subject to one common interpretation by all participants. Furthermore, each data set must be accompanied by metadata that describe the content and context of the data set. These Metadata Guidelines define the meaning of the terms we use. They also define the metadata content that is required in each data set.

The CDB is a generic Campaign Data Base that will hold both selected satellite data sets and data from groundbased measurements and computations. Groundbased in this context covers measurements performed on the ground or inside the atmosphere, with instruments that may be stationary, or may be carried in cars, ships, aircraft, balloons or other vehicles. In many cases the groundbased datasets are created by satellite instruments during tests inside the atmosphere. In some cases groundbased data are created specifically for comparison with satellite data, and are commonly named correlative data. The datasets may be pure measurements, model calculations, or assimilation results (model computations adjusted by assimilation of actual measurements). Depending on the level of finishing, a dataset may have been processed by computer programs that perform anything from simple scaling and calibration to sophisticated outlier removal and assimilation into model computations.

Datasets may be usable for more than one campaign. While some datasets must be protected from viewing by others than campaign or project members, other data sets must be made available for other specified campaigns, or for the entire user community. Extensive mechanisms for user control and data ownership control are included in the system.

These Metadata Guidelines describe a generalised metadata standard based on the Envisat Cal/Val system (Bojkov et al., 2002). The definitions have been carefully chosen to allow new campaign data types to be included, while keeping as much as possible of the original definitions. This is a living document, and modification should be expected to both data definitions, reporting routines and file formats. The CDB consists of a central clearing house for data transfer files, a relational

database index, web interfaces for data providers, data users and administrators, Metadata Guidelines and other documentation, software products for creation and quality control of data transfer files, and a group of support personnel at NILU (working under contract for ESA).

#### A2 Concepts

The multidisciplinary exchange of data in earth observation depends heavily on *good* definitions for data and metadata. Freedom of choice would let different end-users describe similar data sets in very different terms, thus hindering efficient retrieval. To avoid this, we define a small set of data and metadata entities (the structure of our data), and allowed values for each of these entities (the metadata values). The central structural data-definitions are briefly discussed in the following paragraphs.

#### A2.1 Terminology

metadata	Data about data. Parameters that describe, characterize and/or index the data.
parameter	A physical or chemical entity that is measured or computed (often pertaining to data), or predefined (often pertaining to metadata).
dataset	A set of one or more parameters reported in coincident time and space. In most cases, this refers to a collection of parameters in one single data transfer file, and to the time/space frame covered by this file. In some cases, however, the time frame of a dataset is larger, and more than one file is needed to define the entire dataset. In some cases the spatial frame or the number of parameters included in the dataset definition may also be larger than what can be accommodated in a single data transfer file. The original definition of dataset above is recommended, but the flexibility of the main data transfer file format is not always sufficient to support a very large or complex dataset in a single file.
variable	A data parameter to be reported in a dataset. Characterized by variable name, variable mode, and variable descriptor (see detailed descriptions below).
variable name	The primary variable identifier. The name of the physical quantity observed or estimated by the measurement or model calculation
variable mode	The mode generally describes how or in what context the variable was measured.

- *variable descriptor* The descriptor will shift the focus from the normal value of the variable to some other aspect, like its uncertainty, its minimum, a flag, etc.
- *unit* Ideally, any given combination of a variable name, mode and descriptor should have only one natural, legal unit and scale. The CDB adds the possibility to enforce correct use of units as a part of the campaign policy.
- *constant* A constant is named as a variable (with name, mode and descriptor, as required). In a global context the constant may actually be a variable entity, but in the context of a given data transfer file (for the range of independent variables covered by that file), the constant can only hold one single value.
- *independent variable* Each data file must have at least one independent variable (more than one if the dependent variable is multidimensional). The dependency is defined in the context of the current data transfer file. In a global context, the variable may not be independent, but it does not depend on the value of any other variable in the current file.
- *dependent variable* A parameter that is provided as a function of another parameter (for example temperature as a function of time) is called a dependent variable. The parameter on which it depends is an independent variable. The number of independent variables determines the dimensionality of the grid on which the dependent data are provided.
- *data source* An instrument or a model. Data from the source is normally quality controlled, calibrated and scaled before it is formatted into a data file and submitted to the data centre. Some instruments gather samples that must be analysed in a laboratory before results are reported. The sampler is then considered to be the source. In the CDB we add an option to subdivide the data source name. The subdivision may define several channels as part of an instrument. In assimilation it is often convenient to define the output of each component as a separate "instrument channel", which can be named by the component name.
- *data location* The position of the sampled or modelled site (this may be a mobile entity such as a plane or ship).
- **DO** Data Originator. A defined role for a person that may be referenced in a data file. This role does not automatically give web access or file upload privileges.

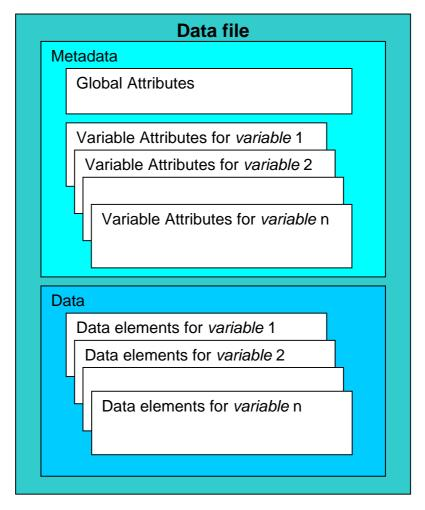
- **DS** Data Supplier. A defined role for a person that is registered in metadata with permission to access the CDB web site, and to upload data files for one or more projects or campaigns.
- **PI** Principal Investigator. A defined role for a person that may be referenced in a data file. This role does not automatically give web access or file upload privileges.

#### A2.2 Data transfer file structure

The main file format is a subset of the HDF 4.1r3 format. The current document limits the user to only use certain features of this format, and to add mandatory metadata information with the variable names and values listed in this document (and the updated on-line versions). In the future, the main file format may be changed to HDF5, which allows more flexibility and more logical formatting of some data types.

When technically feasible (and when required by project policy) the DS will create a data transfer file in the main format for each dataset, and include in this single file both the data and the associated metadata. After checking the file (preferably with the ASC2HDF tool provided from the data centre), the DS will upload the file to the data centre. Sufficient metadata must be available in the header of each file (as specified in Sections 4 and 5). This is required both for proper indexing, and to make the data useful to the end user that retrieves the file. The user will expect to be able to use the data properly without searching for metadata in other sources.

Metadata parameters are divided into Global Attributes (pertaining to an entire dataset contained in one single file), and Variable Attributes (pertaining to one single variable within a dataset). A variable is commonly a chemical component or physical parameter that is reported in a file (the main content of the file). Several variables are normally included in a dataset. The term parameter is in our context normally used for a metadata element (a piece of information about a variable or an entire dataset). The term field is often used for a subdivision of the content of a parameter (for example, a person name parameter consists of both family name and first name). In many cases, a field may be subdivided into sub fields with dot separators.



*Figure 4: Simplified view of the file data structure.* 

For the purposes described here, a dataset normally consists of all data from one single instrument, auxiliary data (such as related meteorological data), and metadata that describe the data. The main data (measurements or calculations) are often referred to as primary data. The auxiliary data are often referred to as secondary data. One particular class of auxiliary data are time and position information. These variables are often independent variables. The primary data and other secondary data parameters are normally dependent variables.

# A2.3 Considerations

In the context of effective data exchange and efficient data management various considerations must be given to the following:

1. The identification (i.e. naming) of the parameter is of great importance. The description (consisting of **variable name** and optional **variable mode** and **variable descriptor**) should allow identification of parameters in various datasets with a similar physical basis. For that reason the **variable name** should contain a basic description in physical terms of the physical quantity estimated and of the geophysical or chemical target that is subject of the measurement, for example TEMPERATURE.AIR. The **variable mode** on the other hand, should emphasise those aspects of the measurement method that prevent simple direct comparison with other estimations: The measurement is

an estimate of the underlying physical quantity, but when comparing estimations obtained with different methods, the differences in variable mode inform the user that differences between the results may actually be due to the estimation method. The third entry, the **variable descriptor**, can be used to construct a related variable that contains additional information (for example: error, uncertainty) on the original variable.

- 2. The variable mode or variable descriptor should not be used to distinguish measurement methods that are characterised by the use of specific but potentially different input values of a physical quantity. Typical examples are reference wavelength or pre-defined depths. Instead, these quantities should be provided as independent variables if several values are applicable to the measurements, or otherwise as constants. In practice this means that numeric values will generally not appear in the variable mode or variable descriptor. The consequence of this consideration is that the data are properly formatted as multidimensional datasets, instead of being presented as one-dimensional slices with independent parameters tucked away in the variable name.
- 3. A minimal set of time and position variables is mandatory: geolocation must be specified in terms of date, time (in the variable DATETIME), latitude, longitude and altitude or depth. If at all possible this geolocation must describe the effective location of the 'object' that is subject of measurement.
- 4. Pressure (PRESSURE) or geopotential height (ALTITUDE.GPH) for the measurement or calculation position is acceptable as an alternative if altitude cannot be provided. If this is not available, the geolocation of the instrument and relevant auxiliary parameters must be provided. In this case the geolocation is expressed as LATITUDE.INSTRUMENT, LONGITUDE.INSTRUMENT, ALTITUDE.INSTRUMENT.
- 5. Data may be reported over several different time scales, such as hourly, daily, monthly or seasonal in length, depending on need. One dataset may be divided into several data files, when this facilitates comparison to satellite data. Since satellite data files typically contain much less than one day of data, correlative data files should generally not contain more than one day of data.
- 6. There is always a possibility that someone can submit an erroneous dataset that appears to be legal in normal integrity checks. Some types of errors are difficult to detect even with stringent quality control routines. To minimise the workload for data originators and data suppliers, there is a tendency to minimise the amount of mandatory metadata. The system has numerous fields for free text comments and additional information from the data originators. Data originators must use these fields liberally to ensure that users gain sufficient knowledge of the data set and its intended usage.
- 7. The metadata guidelines may appear complex. However, the guidelines serve to reduce the complexity inherent in the data exchange problem. The majority of typical errors will be detected before the file is indexed and added to a file tree. This constitutes a major improvement in the management efficiency compared to a file tree that is not supported by such an index database. The

resulting metadata index will facilitate both project management and scientific use of the collected data.

# A3 Formatting issues

#### A3.1 Character set

- All metadata entries should be given with characters contained in the US ASCII character set.
- No special national characters are allowed (Å, ñ, ô, ö, etc.).
- Underscore characters "\_" are used to separate metadata elements from each other, and cannot be part of a metadata element.
- The period symbol "." is used to separate sub fields from each other inside a metadata element.
- Other special characters ?, #, !, &, %, etc. ) should not occur, except in comment text strings.
- Hyphens and apostrophes may occur in names of people, locations or institutions. In other contexts such special characters are not allowed.

## A3.2 Capitalisation

- All metadata entries are generally all capitals.
- Variable names and measurement units are defined with specific capitalisation, and the input routines are case sensitive for such elements.
- File names are always set in lower case.
- Names of persons and addresses should be submitted with natural capitalisation.

## A3.3 Numeric Type

The currently implemented numerical types are found in Table 3.3. These have been chosen carefully for compatibility in FORTRAN, C, IDL and HDF.

Numeric Type	Comment
REAL	HDF: 32 bit floating point numbers (FORTRAN: *4real)
DOUBLE	HDF 64-bit floating point numbers (FORTRAN: *8real)
INTEGER	HDF: 16-bit signed integers (FORTRAN: *2integer)
LONG	HDF: 32-bit signed integers (FORTRAN: *4integer)
STRING	character string (Note that the maximum string length is software/tool dependent)

 Table 3.3:
 Allowed numeric types implemented for the Envisat Cal/Val project.

## A3.4 Fill value

Data elements and metadata parameters cannot be left empty. A missing code (also called fill value) is normally used to fill an element when data is not available, but a measurement has been performed.

## A3.4.1 Numeric fill values

For numbers, the fill value is negative and consists of nines. In absolute value it must be 2 orders of magnitude larger than the absolute value of the real data. If the **VAR\_DATA\_TYPE** is of type floating point, then the fractional data of the fill value must be zeroes to the same number of digits as the measurement data.

## ATTENTION

Special care must be given to the data format to prevent that the larger fill values exceed the number of positions reserved in the data format.

Example: General

Data is of the order 0.1	the fill value must be:	-99.0
Data is of the order 10000	the fill value must be:	-99999999

Example: Exponentials

Data is of the order 2.dddE-6	the fill value is:	-9.000E-4
Data is of the order 2.ddE+6	the fill value is:	-9.00E+8

## A3.4.2 String fill values

For string variables – the fill value is always "ZZZZZZZZZZZ" (10"Z's").

Example: *Strings* 

The datum is a string

the fill value is: ZZZZZZZZZ

#### A3.5 Date formats

There are two date formats used in these guidelines: a numerical format (MJD2000) for data reporting and a string format (ISO 8106) used in the file name construction. The MJD2000 format is used for data records to facilitate calculations and plots.

#### A3.5.1 MJD2000

The Modified Julian Date (MJD2000) used throughout this document is defined as follows:

MJD2000 is 0.000000 on January 1, 2000 at 00:00:00 UTC.

The general algorithm to calculate MJD2000 is as follows:

For a given YYYY, MM, DD, hh, mm, ss:

#### STEP 1: Calculate the Julian date:

```
IF ( MM GT 2 ) THEN
     y = DOUBLE(YYYY)
     m = DOUBLE(MM - 3)
     d = DOUBLE(DD)
ELSE BEGIN
     y = DOUBLE(YYYY - 1)
     \overline{m} = DOUBLE(MM + 9)
     d = DOUBLE(DD)
ENDELSE
    INTEGER( 365.25*( y+4712.0 ) ) +
j =
INTEGER (30.6*m+0.5) + 59.0 + d - 0.5
Check for Julian or Gregorian calendar:
IF ( j LT 2299159.5D0 ) THEN; If Julian calendar.
    jd = j
ELSE
                 If Gregorian calendar.
    gn = 38.0 - INTEGER(3.0*INTEGER(49.0+y/100.0)/4.0)
    jd = j + gn
ENDELSE
```

#### STEP 2: Calculate day fraction

```
df = ( hh*3600.0 + mm*60.0 + ss ) / 86400.0
... for second resolution
or
df = ( hh*3.6E+6 + mm*6.0E+4 + ss*1.0E+3 + ms ) / 8.64E+7
... for milli-second resolution
```

#### STEP 3: Calculate MJD2000

mjd2000 = jd + df - 2451544.5

Example: for 2002/04/20 at 11:29:23 UTC mjd2000 = 840.478738

#### ATTENTION

Special care must be given to the formatting of MJD2000 by reporting the appropriate number of significant figures to represent the actual time resolution.

# A3.5.3 DATETIME (ISO-8106)

The UTC DATETIME representation in ISO-8106 long format is (ISO, 1988):

YYYYMMDDThhmmssZ

where

	YYYY	is the numeric year
	MM	is the numeric month
	DD	is the numeric day
	Т	is a delimiter separating time from date
	hh	is the numeric hour
	mm	is the numeric minute
SS		is the numeric second
	Z	is a flag indicating Universal Time (UTC).

## ATTENTION

When appropriate, MM, DD, hh, mm, ss may require a leading zero.

#### For example 20010101T060501Z.

# A4 Global attributes

To facilitate the understanding of the Global Attributes, three categories have been defined, namely **Originator Attributes** (Section 4.1), **Dataset Attributes** (Section 4.2) and **File Attributes** (Section 4.3). Each metadata parameter in these 3 groups is specified once for each data file. All these attributes (with some very few exceptions) need to be filled in.

Table 4:Overview of required Global Attributes for the Envisat Cal/Val<br/>project. 'X' indicate entries and 'O' indicate optional entries.

<b>Originator Attributes</b>	Section	Entry	Entry type	Req
PI_NAME	4.1.1	Family name; Given Name	2 semi-colon separated	Х
PI_AFFILIATION	4.1.2	Affiliation name, Affiliation Acronym	2 semi-colon separated	Х
PI_ADDRESS	4.1.3	Address; Postal code; Country name	3 semi-colon separated	Х
PI_EMAIL	4.1.4	E-mail address	Single entry	Х
DO_NAME	4.1.5	Family name; Given Name	2 semi-colon separated	Х
DO_AFFILIATION	4.1.6	Affiliation name, Affiliation Acronym	2 semi-colon separated	Х
DO_ADDRESS	4.1.7	Address; Postal code; Country name	3 semi-colon separated	Х
DO_EMAIL	4.1.8	E-mail address	Single entry	Х
DS_NAME	4.1.9	Family name; Given Name	2 semi-colon separated	Х
DS_AFFILIATION	4.1.10	Affiliation name, Affiliation Acronym	2 semi-colon separated	Х
DS_ADDRESS	4.1.11	Address; Postal code; Country name	3 semi-colon separated	Х
DS_EMAIL	4.1.12	E-mail address	Single entry	Х

Dataset Attributes	Section	Entry	Entry type	Req
DATA_DESCRIPTION	4.2.1	Data description	Single entry	Х
DATA_DISCIPLINE	4.2.2	Field; Class; Subclass	3 semi-colon separated	Х
DATA_GROUP	4.2.3	Type; Subtype	2 semi-colon separated	Х
DATA_LOCATION	4.2.4	Location code name	Single entry	Х
DATA_SOURCE	4.2.5	Concatenated:DATA_SOURCE Type + Institute acronym + 3-digit identifier	Concatenated entry	Х
DATA_TYPE	4.2.6	Concatenated:Time scale code + Data level code	Single entry	Х
DATA_VARIABLES	4.2.7	List of variables in the file	n semi-colon separated	Х
DATA_START_DATE	4.2.8	MJD2000	Single entry	Х
DATA_FILE_VERSION	4.2.9	3 digit integer	Single entry (ddd)	Х
DATA_MODIFICATIONS	4.2.10	Description of the data modifications	Single entry	Х
DATA_CAVEATS	4.2.11	Description of the data caveats	Single entry	0
DATA_RULES_OF_USE	4.2.12	Description of the data rules of use	Single entry	0
DATA_ACKNOWLEDGEMENT	4.2.13	Data acknowledgement	Single entry	0
File Attributes	Section	Entry	Entry type	Req
FILE_NAME	4.3.1	Concatenated and underscore separated	Concatenated entry	Х
FILE_GENERATION_DATE	4.3.2	MJD2000	Single entry	Х
FILE_ACCESS	4.3.3	File project association	Semi-colon separated	Х
FILE_PROJECT_ID	4.3.4	Custom project identification related to 4.3.3	Single entry	Х
FILE_ASSOCIATION	4.3.5	File "other" project association	Semi-colon separated	0
FILE_META_VERSION	4.3.6	Meta data version used	2 semi-colon separated (ddRddd; free format)	Х

#### A4.1 Originator attributes

The Originator Attribute metadata entries describe the ownership of the data found in a given file as well as the guidelines for the use and/or publication of these data.

## A4.1.1 PI\_NAME

The Global Attribute **PI\_NAME** is the data's (or instrument's) Principal Investigator's (PI) Name. The PI has the main scientific and/or institutional responsibility for the given data.

#### ATTENTION

If there is no instrument PI for the reported data in the file (as is the case for some operational satellite instruments) – then the Data Submitter (DS) must substitute the PI information with the instrument's affiliation coordinates and institute's information.

Type:	STRING
Format:	Family name; Given names
Entry:	The entry consists of two fields separated by a semicolon.
Example:	PI_NAME = Vik; Aasmund

## A4.1.2 PI\_AFFILIATION

The Global Attribute **PI\_AFFILIATION** is the Principal Investigator's **official** affiliation name and affiliation acronym.

Type:	STRING
Format:	Affiliation name; Affiliation acronym
Entry:	The entry consists of two fields separated by a semicolon.
Example:	PI_AFFILIATION = Norwegian Institute for Air Research; NILU

**Table 4.1.2:** Allowed affiliation names and affiliation acronyms of the agencies and institutes participating in the Envisat Cal/Val project.

AFFILIATION NAME	AFFILIATION ACRONYM
ACRI	ACRI
Airborne Hyperspectral Remote Sensing Systems & Solutions	ITRES
Alfred-Wegener-Institut fuer Polar und Meeresforschung	AWI
Aristotle University of Thessaloniki, Laboratory of Atmospheric Physics	LAP
Australian Institute of Marine Science	AIMS
Belgian Institute for Space Aeronomy	BIRA.IASB
British Antarctic Survey	BAS
Centre National d\'Etudes Spatiales	CNES
Centro de Estudios y Experimentacion de Obras Publicas	CEDEX
Centro de Investigaciones Energeticas, Medioambientales y Tecnologicas	CIEMAT
Chalmers University of Technology	СТН
Commonwealth Scientific and Industrial Research Organisation	CSIRO
Danish Meteorological Institute	DMI
Departement of Geography, University College, London	UCL.GEOG
Department of Meteorology Stockholm University	MISU
Deutscher Wetterdienst	DWD
Deutsches Zentrum fuer Luft- und Raumfahrt	DLR
Dielmo 3D S.L., Valencia	DIELMO
Environmental Research and Services, Florence, Italy	ERS
Estacion Experimenta de Aula Dei-Consejo Superior de Investigaciones Cientificas	EEAD.CSIC
European Centre for Medium-Range Weather Forecasts	ECMWF
European Commission - Joint Research Centre	JRC
European Space Agency	ESA
Finnish Meteorological Institute	FMI
Forschungszentrum Juelich	FZJ
Forschungszentrum Karlsruhe	FZK
Fraunhofer-Institut fuer Atmosphaerische Umweltforschung	IFU
Free University of Berlin	FUB
GKSS Forschungszentrum Geesthacht	GKSS
Hadley Centre	HADCEN
Informus GmbH	INF
Institut fuer Ostseeforschung	IOW
Institut fuer Umweltphysik, Universitaet Bremen	IUP
Institut National de la Recherche Agronomique	INRA
Institute for Environmental Studies - Vrije Universiteit - Amsterdam	IVM

AFFILIATION NAME	AFFILIATION ACRONYM
Institute of Atmospheric Physics - Russian Academy of Sciences	IAP.RAS
Institute of Experimental Meteorology - Russia	IEM
Institute of Meteorology and Water Management	IMWM
Institute of Ocean Sciences	IOS
Instituto de Astrofisica de Andalucia	IAA
Instituto de Desarrollo Regional, Universidad de Castilla-La Mancha	UCLM.IDR
Instituto Nacional de Meteorologia	INM
Instituto Nacional de Tecnica Aerospacial	INTA
Instituto Tecnico Agronomico Provincial (Albacete)	ITAP
International Institute for Geo-Information Science and Earth Observation	ITC
Istituto di Fisica Applicata Carrara	CNR.IFAC
Istituto di Fisica dell Atmosfera del CNR	CNR.ISAC
Istituto di Metodologie per I\'Analisi Ambientale del CNR	CNR.IMAA
Kyrgystan State National University	KSNU
Laboratoire de Meteorologie Dynamique du CNRS	CNRS.LMD
Laboratoire de Physique et Chimie de IVEnvironnement du CNRS	CNRS.LPCE
Laboratoire de Physique et Chimie Marines du CNRS	CNRS.LPCM
Laboratoire de Physique Moleculaire et Applications du CNRS	CNRS.LPMA
Laboratoire des Sciences de l\'Image, de l\'Informatique et de la Teledetection (CNRS/ULP)	LSIIT
Laboratoire pour I/Utilisation du Rayonnement Electromagnetique	LURE
Leibniz Institut fuer Atmosphaerenphysik	IAP
Los alamos national laboratory	LANL
Main Geophysical Observatory - Russia	MGO
Management Unit of the North Sea Mathematical Models	MUMM
Meteorological Service of Canada	MSC
NASA\'s Goddard Space Flight Centre	NASA.GSFC
NASA\'s Jet Propulsion Laboratory	NASA.JPL
NASA\'s Jet Propulsion Laboratory - Table Mountain Facility	NASA.JPL.TMF
NASA\'s Langley Research Centre	NASA.LRC
National Center for Atmospheric Research	NCAR
National Institute for Environmental Studies, Tsukuba, Japan	NIES
National Institute of Public Health and the Environment	RIVM
National Institute of Water and Atmospheric Research	NIWA
National Oceanic and Atmospheric Administration	NOAA
National Physical Laboratory	NPL
National Taras Shevchenko University of Kyiv	KTSU
NOAA National Environmental Satellite Data and Information Service	NOAA.NESDIS
Norwegian Institute for Air Research	NILU
Norwegian Institute for Water Research	NIVA
Observatoire de Bordeaux (INSU/CNRS)	OBORDEAUX
Observatoire de Neuchatel	ON
Plymouth Marine Laboratory	PML
Remote Sensing Application Consultants	RSAC
Royal Meteorological Institute of Belgium	RMI
Royal Netherlands Meteorological Institute	KNMI
Russian Central Aerological Observatory	CAO
Rutherford Appleton Laboratory	RAL
Service Central d\'Exploitation Meteorologique	SCEM
Service d\'Aeronomie du CNRS	CNRS.SA
Smithsonian Astrophysical Observatory	SAO
St.Petersburg State University	SPBSU
Stockholm University	SU
Swedish Environmental Research Institute	IVL
Swedish Institute of Space Physics	IRF
Swiss Federal Institute of Technology - Zurich	ETHZ

AFFILIATION NAME	AFFILIATION ACRONYM
United Kingdom Meteorological Office	UKMO
Universidad de Castilla-La Mancha	UCLM
Universita degli Studi di Napoli \"Federico II\"	UNINA
Universite de la Reunion Laboratoire de Physique de l\'Atmosphere	UREUNION.LPA
University of Athens, Department of Physics, Division of Applied Physics	UOA
University of Bern	UBERN
University of Bonn	UBONN
University of Bremen	UBREMEN
University of Cambridge, Department of Chemistry	UCAMB.CHEM
University of Denver	DU
University of Frankfurt	UFRANKFURT
University of Heidelberg	UHEIDELBERG
University of I\'Aquila	UNIVAQ
University of Leicester	ULEICESTER
University of Liege	ULG
University of Lisbon	UL
University of Massachusetts	UMASS
University of Miami	UMIAMI
University of Milano	UNIMI
University of Nagoya	UNAGOYA
University of Oslo	UIO
University of Reading Data Assimilation Research Centre	UREADING.DARC
University of Reims	UREIMS
University of Sao Paulo	UNESP
University of Southampton	USOUTHAMPTON
University of Toronto	UT
University of Valencia	UVAL
University of Valencia, Facultad de Fisica	UVAL.FISICA
University of Valencia, Escuela Tecnica Superior de Ingenieria	UVAL.ETSE
University of Washington	UWAS
University of Wales Aberystwyth	UWA
University of Wollongong	UOW

# A4.1.3 PI\_ADDRESS

The Global Attribute **PI\_ADDRESS** is the Principal Investigator's official mailing address. The country name must be the English entry in ISO 3166-1:1997 (ISO, 1997).

Type:	STRING
Format:	Address; Postal code; Country name
Entry:	Three fields separated by semicolons
Example:	PI_ADDRESS = P.O. Box 100; N-2027 Kjeller; Norway

# A4.1.4 PI\_EMAIL

The Global Attribute **PI\_EMAIL** is the Principal Investigator's e-mail address.

Type:	STRING
Format:	Free format
Entry:	Single field
Example:	PI_EMAIL = aasmund.vik@nilu.no

## A4.1.5 DO\_NAME

The Global Attribute **DO\_NAME** is the Data Originator's (DO) Name. The DO may or may not be the same person as the PI. It is often important to distinguish the DO from the PI, since the person that has performed the measurements, computed and quality controlled the results, may know details of which the PI is not aware.

Type;	STRING
Format:	Family name; Given names
Entry:	The entry consists of two fields separated by a semicolon.
Example:	DO_NAME = Krognes; Terje

## A4.1.6 DO\_AFFILIATION

The Global Attribute **DO\_AFFILIATION** is the Data Originator's **official** affiliation (the DO\_AFFILIATION may differ from the PI\_AFFILIATION).

Type:	STRING
Format:	Affiliation name; Affiliation acronym
Entry:	The entry consists of two fields separated by a semicolon.
Example:	DO_AFFILIATION = Norwegian Institute for Air Research; NILU

## A4.1.7 DO\_ADDRESS

The Global Attribute DO\_ADDRESS is the Data Originator's mailing address (the DO\_ADDRESS may differ from the PI\_ADDRESS). The country name must be the English entry in ISO 3166-1:1997 (ISO, 1997).

Type:	STRING
Format:	Address; Postal code; Country name
Entry:	Three fields separated by semicolons
Example:	DO_ADDRESS = P.O. Box 100; N-2027 Kjeller; Norway

## A4.1.8 DO\_EMAIL

The Global Attribute **DO\_EMAIL** is the Data Originator's e-mail address (the DO\_EMAIL may differ from the PI\_EMAIL).

Type:	STRING
Format:	Free format
Entry:	Single field
Example:	DO_EMAIL = terje.krognes@nilu.no

#### A4.1.9 DS\_NAME

The Global Attribute **DS\_NAME** is the Data Submitter's (DS) Name (the DS may or may not be the same person as the PI or the DO). Sometimes data are processed by and forwarded to the data centre by an additional person or institution. An institution that extracts a subset of the original dataset, may be named a Data Submitter.

# ATTENTION

The Data Submitter must be a registered user of the database, either as Principal Investigator or as Co-Investigator. To obtain this status, the DS must submit a signed data protocol to the data centre.

Type;	STRING
Format:	Family name; Given names
Entry:	The entry consists of two fields separated by a semicolon.
Example:	DS_NAME = De Maziere; Martine

## A4.1.10 DS\_AFFILIATION

The Global Attribute **DS\_AFFILIATION** is the Data Submitter's **official** affiliation (he DS\_AFFILIATION may differ from the PI\_AFFILIATION and DO\_AFFILIATION).

Type:	STRING			
Format:	Affiliation name; Affiliation acronym			
Entry:	The entry consists of two fields separated by a semicolon.			
Example:	DS_AFFILIATION = Belgian Institute for Space Aeronomy;			
-	BIRA.IASB			

#### A4.1.11 DS\_ADDRESS

The Global Attribute DS\_ADDRESS is the Data Submitter's mailing address (the DS\_ADDRESS may differ from the PI\_ADDRESS and DO\_ADDRESS). The country name must be the English entry in ISO 3166-1:1997 (ISO, 1997).

Type:	STRING
Format:	Address; Postal code; Country name
Entry:	Three fields separated by semicolons
Example:	DS_ADDRESS = Ringlaan 3; B-1180 Brussels; Belgium

## A4.1.12 DS\_EMAIL

The Global Attribute **DS\_EMAIL** is the Data Submitter's e-mail address (the DO\_EMAIL may differ from the PI\_EMAIL and the DO\_EMAIL).

Type:	STRING
Format:	Free format
Entry:	Single field
Example:	DS_EMAIL = Martine.deMaziere@bira-iasb.oma.be

## A4.2 Dataset attributes

The global **Dataset Attributes** provide detailed description of the data contained in the given file. These attributes include the type and identity of the instrument or model, the discipline of the data, a list of the variables included in the file, etc. The Global Attribute **DATA\_DESCRIPTION** is a brief sentence describing the data content.

Type:	STRING		
Format:	Descriptive text, free format		
Entry:	Single field		
Example:	DATA_DESCRIPTION= Weekly NILU ozonesonde launch from		
	Orland, Norway.		

#### A4.2.2 DATA\_DISCIPLINE

The Global Attribute **DATA\_DISCIPLINE** is a character string describing the field of research to which the data in the file belongs. The string refers to the research field and area of the data.

Type:	STRING
Format:	Field; Class; Subclass
Entry:	3 semicolon-separated fields
Example:	DATA_DISCIPLINE = ATMOSPHERIC.CHEMISTRY; INSITU;
-	BALLOON

 Table 4.2.2a: Allowed DATA\_DISCIPLINE Field attribute entries. An entry consists of the combination of one of each Field, Class, and Subclass.

DATA_DISCIPLINE (Discipline Field)	Comment	Debate
ATMOSPHERIC.CHEMISTRY	Entire atmosphere, chemistry only	
ATMOSPHERIC.DYNAMICS	Entire atmosphere, dynamics only	
ATMOSPHERIC.PHYSICS	Entire atmosphere, chemistry & dynamics	
LAND.SURFACE.GEOPHYSICS		
LAND.SURFACE.BIOLOGY	Covers vegetation and soil characteristics	Created for DAISEX demo, December 2003.
LUNAR.PHYSICS		
OCEANOGRAPHIC.BIOLOGY	Ocean, biology only	
OCEANOGRAPHIC.CHEMISTRY	Ocean, chemistry only	
OCEANOGRAPHIC.DYNAMICS	Ocean, dynamics only	
OCEANOGRAPHIC.PHYSICS	Ocean, chemistry and dynamics	
SOLAR.PHYSICS		
STELLAR.PHYSICS		

 Table 4.2.2b:
 Allowed DATA\_DISCIPLINE Class attribute entries. An entry consists of the combination of one of each Field, Class, and Subclass.

DATA_DISCIPLINE (Discipline Class)	Comment
INSITU	
NUMERICAL.SIMULATION	
REMOTE.SENSING	
SAMPLE	

 Table 4.2.2c:
 Allowed DATA\_DISCIPLINE Subclass attribute entries. An entry consists of the combination of one of each Field, Class, and Subclass.

DATA_DISCIPLINE (Discipline Subclass)	Comment
AIRCRAFT	
ASSIMILATION	data assimilation = combined use of model and experimental data
BALLOON	
BUOY	
GROUNDBASED	
MODEL	
MOORING	
PLATFORM	For marine use only
ROCKET	
SATELLITE	includes the space shuttle platform
SHIP	

# A4.2.3 DATA\_GROUP

The Global Attribute DATA\_GROUP is a 2-fields entry, specifying (1) the origin of the data (experimental or model or a combination of both), and (2), the spatial characteristics of the data. The spatial characteristics include the dimensionality of the spatial grid of the dataset for a single data element, in addition to the information whether the 'footprint' of the spatial grid varies in space with time, i.e., over the successive data elements.

These concepts are best explained by considering the example of a travelling LIDAR system: At a given point in time, this LIDAR system provides measurements at a single latitude and longitude location but for multiple altitudes. With time, this 1-dimensional spatial grid (fixed latitude and longitude, vector of altitudes), is moving in latitude and longitude. The 2 field entry for this example thus becomes EXPERIMENTAL; PROFILE.MOVING.

#### NOTE

## The dimensionality that is expressed in DATA\_GROUP by SCALAR (0D), PROFILE (1D) and FIELD (2D or more) only refers to the spatial dimensionality.

Format:	Type; Subtype
Entry:	2 semicolon-separated fields
Example 1:	A timeseries of column measurements from a ground-based instrument will have DATA_GROUP = EXPERIMENTAL; SCALAR.STATIONARY.

Example 2: A 3D model output on a fixed spatial grid will have ... DATA\_GROUP = MODEL; FIELD.STATIONARY.

 Table 4.2.3a:
 Allowed DATA\_GROUP Type entries. An entry consists of a combination of a Type and a Subtype.

DATA_GROUP (Group Type)	Comment
EXPERIMENTAL	Measurements
MIXED	I.e. assimilation analyses
MODEL	

 Table 4.2.3b:
 Allowed DATA\_GROUP Subtype entries. An entry consists of a combination of a Type and a Subtype.

DATA_GROUP (Group Subtype)	Comment
SCALAR.MOVING	
SCALAR.STATIONARY	
PROFILE.MOVING	
PROFILE.STATIONARY	
FIELD.MOVING	
FIELD.STATIONARY	

# A4.2.4 DATA\_LOCATION

The Global Attribute **DATA\_LOCATION** is the code of the location, normally based on a fixed location (i.e. a station) or a moving platform name (i.e. a plane, a ship, a buoy, etc.), that the data originates from.

## NOTE

Depending on specific campaign policy, the data location for a moving platform (aircraft or ship) may be named after the air strip (where the aircraft is based for the duration of the campaign) or the body of water that the ship is cruising through.

# ATTENTION

If the name consists of two or more words, they are separated with periods (.), blanks (space characters) should not occur in the names.

Type:STRINGFormat:Refer to Table DATA\_LOCATIONEntry:Single fieldExample:DATA\_LOCATION = ORLAND

DATA_LOCATION (Location)	Comment	DEBATE	Longitude	Latitude	Elevation
ABERYSTWYTH			-004.1	+052.4	
ADEOS2					
ADRIATIC.SEA					
AIRE.SUR.L.ADOUR	Aire sur N'Adour				
ALT1	Alert, GPS antenna on Hilton building roof	Specified in ESAG02 documentation.High resolution needed for GPS position.	-62.32675594	82.51143720	56.271
ALT2	Alert, GPS antenna on tripod behid fuel tanks	Specified in ESAG02 documentation.High resolution needed for GPS position.	-62.31546422	82.51110986	42.810
ALOMAR	Alomar, Andøya		+016.0	+069.3	385
ALPILLES					
AMBURLA.SITE1					
ANDENES	Airport, Andøya		+016.2	+069.3	14
ARHANGELSK			+040.5	+068.6	
AROSA			+009.7	+046.8	1840
ARRIVAL.HEIGHTS	Arrival Heights		+166.7	-077.8	190
ATHENS			+023.4	+037.6	
ATLANTIC					
AUSTRALIAN.SEA					
BALTIC.SEA					
BARENTSBURG					
BARRAX	DAISEX study area http://io.uv.es/projects/daisex/	Specified in ESA CDB work statement for DAISEX.			
BAUCE					
BAURU			-049.0	-022.3	300
BELGRANO			-034.6	-077.9	50
BE.130					
BE.230					
BE.MC5					
BERN			+007.5	+047.0	550
BILTHOVEN					

DATA_LOCATION (Location)	Comment	DEBATE	Longitude	Latitude	Elevation
BLANCARES	DAISEX permanent station http://io.uv.es/projects/daisex/	Specified in ESA CDB work statement for DAISEX.	-002.1	+039.1	
BLANES					
BRASIL					
BREMEN					
CARIBBEAN					
COLMAR	http://io.uv.es/projects/daisex/	Specified in ESA CDB work statement for DAISEX.			
COLOMBIA	Specified for the SAREX campaign				
COSTA.RICA	Specified for the SAREX campaign				
CNP	Constape Pynt, GPS antenna on roof of Personnel Building	Specified in ESAG02 documentation. High resolution needed for GPS position. MDB 20040228: Not yet evaluated. NILU 20040318: Extended info now in matedata	-22.64819019	77.74451119	70.770
	De Bilt	metadata.			
DE.BILT DESERT.ALGERIA.SITE1	De Diil			l	
DESERT.ALGERIA.SITE1					
DESERT.ALGERIA.SITE3					
DESERT.ALGERIA.SITE4					
DESERT.ALGERIA.SITE5					
DESERT.ARABIA.SITE1					
DESERT.ARABIA.SITE2					
DESERT.ARABIA.SITE3					
DESERT.EGYPT.SITE1					
DESERT.LIBYA.SITE1					
DESERT.LIBYA.SITE2					
DESERT.LIBYA.SITE3					
DESERT.LIBYA.SITE4					
DESERT.MALI.SITE1					
DESERT.MAURITANIA.SITE1					
DESERT.MAURITANIA.SITE2					
DESERT.NIGER.SITE1					
DESERT.NIGER.SITE2					
DESERT.NIGER.SITE3					
DESERT.SUDAN.SITE1					
DUMONT.D.URVILLE	Dumont d\'Urville		+140.0	-066.7	20
DUNHUANG.SITE1					
DYFAMED	Buoy				
EGBERT					
EKATERINBURG					
EKRAFANE					
ENGLISH.CHANNEL					
EOS.AQUA	EOS-AQUA Satellite				
EOS.AURA	EOS-AURA Satellite				
EOS.TERRA	EOS-TERRA Satellite				
EP	Earth Probe satellite				
ERBS	Earth Radiation Budget Satellite				
ERS2	ESA ERS-2 satellite				
ESRANGE	Radar Hill		+021.1	+067.9	485
EUREKA			-086.4	+080.1	610
FALCON	DLR Falcon Aircraft				
FINLAND	2 2 alcont moran				
FONTAINEBLEAU	EMAC site		+002.6	+048.4	
FORLI			1002.0	1010.4	
FORT.SUMNER	Fort Sumner			<u> </u>	
	Specified for the BACCHUS				
FRASCATI FRENCH.GUIANA	campaign Specified for the SAREX				

DATA_LOCATION (Location)	Comment	DEBATE	Longitude	Latitude	Elevation
	campaign				
GAP GARDERMOEN					
GARMISCH	Garmisch-Partenkirchen				
GEOPHYSICA	M-55				
GERMAN.BIGHT	MF-00				
GILCHING	EMAC site		+011.3	+048.2	
GLOBAL	Model or satellite global				
GOTLAND	coverage only				
GREENLAND.SITE1					
GSFC	NASA-GSFC				
GUYANA	Specified for the SAREX campaign				
HALLEY.BAY	Halley Bay		-026.8	-075.6	
HANTY.MANSIYSK					
HARESTUA			+010.8	+060.2	580
HARTHEIM	http://io.uv.es/projects/daisex/	Specified in ESA CDB work statement for DAISEX.			
HAY.SITE1					
HOBART					
HOHENPEISSENBERG			+011.0	+047.5	980
INDIAN.OCEAN					
IRKUTSK					
IRSP3	Indian Satellite IRS-P3				
ISL.DIKSON					
ISL.HEISA					
ISL.KOTELNIY					
ISSYK.KUL					
IZANA			-016.5	+028.3	2367
JOKIOINEN					
JUNGFRAUJOCH	International Scientific Station of the Jungfraujoch		+008.0	+046.6	3580
KARAGANDA					
KARLSRUHE					
KEFLAVIK			-022.6	+064.0	38
KERGUELEN.ISLANDS	Kerguelen Islands		+070.3	-049.4	10
KIRUNA			+020.4	+067.8	419
KISLOVODSK			+042.7	+043.7	
KITT.PEAK			-111.5	+032.0	2090
KRASNOYARSK					
KUS	Kulusuk airport temporary station, GPS reference	ESAG02 Raw Data Report, September 2002. MDB 20040228: Request more info,	-37.15332542	65.57792386	72.042
		ambiguous name. NILU 20040318: Extended info now in metadata.			
L.AQUILA	L\'Aquila	motadata.			
LA.REUNION	Saint-Denis de La Reunion		+055.5	-020.9	10
LA.REUNION	Permanent station for for Surface Fluxes and Meteorological Data (http://io.uv.es/projects/daisex/	Specified in ESA CDB work statement for DAISEX. MDB 20040212:	-2.082	39.042	
	follow links to "Ground Instruments" and "Permanent Stations")	Request more info. NILU 20040318: Extended info now in metadata.	2.002	<u> </u>	
LAS.TIESAS.LISIMETRO	Permanent station for for Surface Fluxes and Meteorological Data (http://io.uv.es/projects/daisex/	Specified in ESA CDB work statement for DAISEX	-2.090	39.058	

DATA_LOCATION (Location)	Comment	DEBATE	Longitude	Latitude	Elevation
	follow links to "Ground Instruments" and "Permanent Stations")	MDB 20040212: Request more info NILU 20040318: Specified in CDB Specification document from ESA, Appendix A, with different position from			
= = =		LAS.TIESAS.ANCHOR.			
LAUDER LEGIONOWO			+169.7	-045.1	370
LEON					
LOVOSERO					
LULEA	Radiosonde		+022.1	+065.6	
LYR.8.5A	Svalbard, GPS antenna	Specified in ESAG02 documentation. High resolution needed for GPS position. MDB 20040228: Ambiguous - what is the full name? NILU 20040318: This is the full name used in the ESAG02 Raw data report.	15.49307619	78.24762997	52.516
LYR.8.5B	Svalbard, GPS antenna	Specified in ESAG02 documentation. High resolution needed for GPS position. MDB 20040228: Ambiguous - what is the full name? NILU 20040318: This is the full name used in the ESAG02 Raw data report.	15.49307719	78.24762914	52.560
LYR.9.5	Svalbard, GPS antenna	Specified in ESAG02 documentation. High resolution needed for GPS position. MDB 20040228: Ambiguous - what is the full name? NILU 20040318: This is the full name used in the ESAG02 Raw data report.		78.24762906	52.550
MACQUARIE.ISLAND	Macquarie Island		+159.0	-054.8	
MALEDIVES MARAMBIO					
MARKOVO					
MAUNA.LOA	Mauna Loa		-155.6	+019.5	3397
MEDITERRANEAN					
METEOR.3M	sattelite				
METOP1 MIR	sattelite Montgolfier InfraRed				
MONKS.WOOD					
MONTE.CIMONE					
MORETON.BAY	Moreton Bay				
MOSCOW			+037.6	+055.8	
MURMANSK			+033.1	+069.0	
NAIROBI					

DATA_LOCATION	Comment	DEBATE	Longitude	Latitude	Elevation
(Location) NEUCHATEL			+007.0	+047.0	487
NEUMAYER	Neumayer Station		+007.0	-070.6	407
	Northern Hemisphere (model		+000.4	-070.0	
NH	or satellite use only)				
NH.HIGH.LATITUDE					
NH.LOW.LATITUDE	_				
NH.MID.LATITUDE NIKOLAEVSK					
	Satellite in NOAA TIROS-N				
NOAA14	program				
NOAA16	Satellite in NOAA TIROS-N program				
NORTH.ATLANTIC					
NORTH.SEA					
		Specified in ESAG02 documentation. High resolution needed for GPS position.			
NRD1	Station Nord, GPS antenna or roof of building 7	full name?	-16.66209092	81.60141603	70.037
		NILU 20040318: This is the full name used in the ESAG02 Raw data report.			
		Specified in ESAG02 documentation. High resolution needed for GPS position.			
NRD2	Station Nord, GPS antenna or roof of building 22 ("Polar2")	MDB 20040228: Ambiguous - what is the full name?	-16.65691044	81.59715722	67.514
		NILU 20040318: This is the full name used in the ESAG02 Raw data report.			
NY.ALESUND	Ny-Ålesund		+011.9	+078.9	15
O.BORDEAUX	Observatoire de Bordeaux		-000.5	+044.8	73
OBERPFAFFENHOFEN					
OBNINSK					
	sattelite				
ОНР	Observatoire de Haute Provence		+005.7	+043.9	679
OLENEK					
OMSK			+073.4	+054.9	
OOSTENDE	EMAC site		+002.7	+051.3	
ORLAND	Ørland				
OSLO					
PARAMARIBO PAYERN	+		+007.0	±046 P	491
PECHORA	1		+007.0 +057.1	+046.8 +065.1	491
PENCK	Ship "Professor Albrecht		1007.1	1000.1	
PERTH	Penck"				
PERUGIA					
PETCHORA					
	Diotoou do Durre		1005.0	1044.0	0550
PLATEAU.DE.BURE POLARSTERN	Plateau de Bure AWI Polarstern research ship		+005.9	+044.6	2550
POTENZA			+015.7	+040.6	820
PUNTA.ARENAS	Punta Arenas				020
ROME					
ROTHERA			-068.1	-067.6	
SALEKHARD			+066.7	+066.5	419
SAMARA					

DATA_LOCATION (Location)	Comment	DEBATE	Longitude	Latitude	Elevation
SAN.PIETRO.CAPOFIUME					
		Specified in ESAG02 documentation. High resolution needed for GPS position (missing)			
SCO1	KMS permanent GPS station in Scoresbysund	MDB 20040228: Ambiguous - what is the full name?			
		NILU 20040318: This is the full name used in the ESAG02 Raw data report.			
SCORESBYSUND		,	-022.0	+070.5	10
		Specified in ESAG02 documentation. High resolution needed for GPS position.			
SFJ	Kangerlussuaq, GPS antenna at meteorological hut	MDB 20040228: Ambiguous - what is the full name?	-49.29731186	67.00601436	72.014
		NILU 20040318: This is the full name used in the ESAG02 Raw data report.			
SH	Southern Hemisphere (model or satellite use only)				
SH.HIGH.LATITUDE	or satellite use only)				
SH.LOW.LATITUDE					
SH.MID.LATITUDE SIDERADOUGOU					
SODANKYLA	Sodankÿla		+026.7	+067.4	100
SONDRESTROMFJORD	Codamiyia		-050.7	+067.0	180
SONORASITE1					
SOUTHAMPTON SPOT4	00#0///0				
ST.PETERSBURG	sattelite				
SUMMIT	Greenland		-038.5	+072.6	3202
TABLE.MOUNTAIN	Table Mountain Facility		-117.7	+034.4	2300
			+172.9	+001.4	0
THANGOO.SITE1 THESSALONIKI					
	7. / / 0. 000	Specified in ESAG02 documentation. High resolution needed for GPS position.			
ТНО	Thule Air Base, GPS antennaon metal rod off Greenland home rule housing building	MDB 20040228: Ambiguous - what is the full name?	-68.79667478	76.53789506	43.884
		NILU 20040318: This is the full name used in the ESAG02 Raw data report.			
		Specified in ESAG02 documentation. High resolution needed for GPS position.			
ТНИЗ	Thule Air Base, KMS permanent GPS station	MDB 20040228: Ambiguous - what is the full name?			
		NILU 20040318: This is the full name used in the ESAG02 Raw data report.			
THULE			-068.7	+076.5	30

DATA_LOCATION	Comment		Longitud		Flowetter
(Location)	Comment	DEBATE	Longitude	Latitude	Elevation
TIKSI					
TINGATINGANA TOGO					
		Specified in ESA CDB work statement for DAISEX			
TOMELLOSO	DAISEX study area	MDB 20040212: Request more info			
		NILU 20040318: Used in DAISEX data files.			
TOMELLOSO.ANCHOR	Permanent station for for Surface Fluxes and Meteorological Data (http://io.uv.es/projects/daisex/ follow links to "Ground Instruments" and "Permanent Stations")	-			
томѕк		TOTT LOA, Appendix A.			
TORONTO			-079.5	+043.8	150
TOWNSVILLE					
TRAPANI					
TROMSO	EISCAT		+019.2	+069.6	
TSUKUBA.NDSC			140.13	36.05	+025.0
TUNISIA	Specified for the AQUIFER campaign				
TURA					
UARS UCCLE	UARS satellite				
VANSCOY			-106.0	+052.0	
VENEZUELA	Specified for the SAREX campaign		-700.0	+032.0	
VERNADSKY VITIM			-064.3	-065.3	
VLADIVOSTOK					
VOLGOGRAD					
VORONEZH					
WEILHEIM	EMAC site		+011.1	+048.0	
WMO????	TAO Buoy				
WMO13008	TAO Buoy		-038.0	+015.0	
WMO13009	TAO Buoy		-038.0	+008.0	
WMO13010	TAO Buoy		+000.0	+000.0	
WMO13011 WMO15001	TAO Buoy TAO Buoy		-010.0 -010.0	+002.0 -010.0	
WMO15002	TAO Buoy TAO Buoy		-010.0	+000.0	
WMO15003	TAO Buoy		-010.0	-005.0	
WMO15004	TAO Buoy		-023.0	+000.0	
WMO15005	TAO Buoy		-010.0	-002.0	
WMO31001	TAO Buoy		-035.0	+000.0	
WMO31002	TAO Buoy		-038.0	+004.0	
WMO32303	TAO Buoy		-095.0	+005.0	
WMO32304	TAO Buoy		-095.0	-005.0	
WMO32305	TAO Buoy		-095.0	-008.0	
WMO32315	TAO Buoy		-110.0	+005.0	
WMO32316 WMO32317	TAO Buoy TAO Buoy		-110.0 -110.0	+002.0 -002.0	
WM032317 WM032318	TAO Buoy TAO Buoy		-110.0	-002.0	
WM032319	TAO Buoy		-110.0	-003.0	+
WM032320	TAO Buoy		-095.0	+002.0	
WMO32321	TAO Buoy		-095.0	+000.0	
WMO32322	TAO Buoy		-095.0	-002.0	
WMO32323	TAO Buoy		-110.0	+000.0	
WMO41026	TAO Buoy		-038.0	+012.0	
WMO43001	TAO Buoy		-110.0	+008.0	
WMO43301	TAO Buoy		-095.0	+008.0	

DATA_LOCATION (Location)	Comment	DEBATE	Longitude	Latitude	Elevation
WMO46134	TAO Buoy				
WMO46146	TAO Buoy		-123.7	+049.3	
WMO51006	TAO Buoy		-140.0	+009.0	
WMO51007	TAO Buoy		-140.0	+005.0	
WMO51008	TAO Buoy		-140.0	+002.0	
WMO51009	TAO Buoy		-140.0	-002.0	
WMO51010	TAO Buoy		-170.0	+000.0	
WMO51011	TAO Buoy		-125.0	+000.0	
WMO51014	TAO Buoy		-140.0	-005.0	
WMO51015	TAO Buoy		-125.0	+005.0	
WMO51016 WMO51017	TAO Buoy TAO Buoy		-125.0 -125.0	+002.0 -002.0	
WM051017 WM051018	TAO Buoy TAO Buoy		-125.0	-002.0	-
WM051018	TAO Buoy TAO Buoy		-125.0	-005.0	
WMO51019 WMO51020	TAO Buoy TAO Buoy		-155.0	+005.0	
WM051020	TAO Buoy		-155.0	+002.0	
WM051021	TAO Buoy		-155.0	-002.0	
WMO51022	TAO Buoy		-155.0	+000.0	
WMO51301	TAO Buoy		-155.0	+008.0	
WMO51302	TAO Buoy		-155.0	-008.0	1
WMO51303	TAO Buoy		-170.0	+005.0	
WMO51304	TAO Buoy		-170.0	-005.0	
WMO51305	TAO Buoy		-170.0	+002.0	
WMO51306	TAO Buoy		-170.0	-002.0	
WMO51307	TAO Buoy		-125.0	+008.0	
WMO51308	TAO Buoy		-125.0	-008.0	
WMO51309	TAO Buoy		-170.0	+008.0	
WMO51310	TAO Buoy		-170.0	-008.0	
WMO51311	TAO Buoy		-140.0	+000.0	
WMO52001	TAO Buoy		+165.0	+002.0	
WMO52002	TAO Buoy		+165.0	-002.0	
WMO52003	TAO Buoy		+165.0	+005.0	
WMO52004	TAO Buoy		+165.0	-005.0	-
WMO52006	TAO Buoy		+165.0	+008.0	
WMO52007 WMO52008	TAO Buoy		+165.0 +156.0	-008.0 +005.0	
WMO52008 WMO52010	TAO Buoy		+156.0	-005.0	
WMO52010 WMO52011	TAO Buoy TAO Buoy		+156.0	+002.0	
WM052012	TAO Buoy TAO Buoy		+156.0	-002.0	
WM052302	TAO Buoy TAO Buoy		+147.0	+005.0	
WM052302 WM052307	TAO Buoy		+137.0	+003.0	
WM052309	TAO Buoy		-180.0	+002.0	
WMO52310	TAO Buoy		-180.0	+002.0	
WMO52311	TAO Buoy		-180.0	+000.0	
WMO52312	TAO Buoy		-180.0	-002.0	
WMO52313	TAO Buoy		-180.0	-005.0	1
WMO52315	TAO Buoy		-180.0	+008.0	
WMO52316	TAO Buoy		-180.0	-008.0	
WMO52317	TAO Buoy		+156.0	+000.0	
WMO52318	TAO Buoy		+147.0	+000.0	
WMO52319	TAO Buoy		+156.0	+008.0	
WMO52321	TAO Buoy		+165.0	+000.0	
WMO53001	TAO Buoy		+116.0	+018.0	
WMO53002	TAO Buoy		+114.0	+013.0	<u> </u>
WMO53003	TAO Buoy		+115.0	+015.0	
WOLLONGONG			+150.9	-034.4	30
YAKUTSK			+129.6	+062.0	
YUZHNO.SAHALINSK			. 400.4	.0077	<b>F</b> 0
			+123.4	+067.7	50
ZUGSPITZE ZVENIGOROD			+011.2 +035.8	+047.4 +055.7	2964
ZWALM	EMAC site		+035.8	+055.7 +051.0	ł

# A4.2.5 DATA\_SOURCE

The Global Attribute **DATA\_SOURCE** consists of three elements. These are the type of instrument or numeric model that created the data (the type may consist of several dot-separated words), the organisation that owns the instrument/model (which may differ from the organisations of the PI, the DO and the DS), and a unique numeric identifier concatenated to the organisation acronym (refer to the Affiliation acronyms in **Table 4.1.2** above).

Each laboratory must assure that no two instruments of the same type have the same identifier, even if they are operated in different locations (a simple number is a sufficient identifier). For example, if NILU acquired a second SAOZ instrument, the entire attribute for NILU's second instrument would become: UVVIS.SAOZ\_NILU002

This instrument identification system allows each laboratory to create a worldwide unique identifier for each instrument, without conflict with other laboratories. Any laboratory may operate several instruments of the same type at the same location without identification errors. The instruments may be re-used at different locations, while the instrument history remains traceable. The instruments may be brought to national or international inter-calibration experiments at some common location without naming conflicts. In this particular case, a name is required for each instrument, even if each laboratory has only one. Therefore the naming system must be enforced even for single instruments.

## ATTENTION

Instrument names should in general not contain the parameters that it measures. Other metadata entries will ensure that this information is available to the data file users.

## **RECOMMENDATION**

When an instrument is taken out of service, the identifier must not be reused for another instrument.

#### NOTE

A particular case exists for instruments that are used as "consumables" (for example weather sondes that are often lost after the balloon flight). In such cases a unique identifier may be useless. The identifier 000 is therefore reserved for the NON-UNIQUE case. A laboratory may re-use this particular identifier any number of times.

Type:	STRING
Format:	Type (from <b>Table 4.2.5</b> ) and Institute acronym (from <b>Table 4.1.2</b> )
	concatenated with a unique 3-digit identifier (for example 001,
	007 or 111)
Entry:	2 fields concatenated by an underscore
Example 1:	DATA_SOURCE = FTIR_NILU001
Example 2:	DATA_SOURCE = UVVIS.SAOZ_NILU002

# Table 4.2.5:Allowed entries for DATA\_SOURCE Type in CDB campaigns.

DATA_SOURCE		
(Instrument Type)	Comment	Debate
AATSR	only to be used for non-measurement data like for example the averaging kernels that are derived from theoretical analysis	SEN2FLEX adds AATSR data to this database
AC9		
AHS	Airborne hyperspectral scanner	SEN2FLEX
AIRFLEX	Airborne multi-wavelength passive fluorescence detector	SEN2FLEX
AIRMISR		
ALTIMETER.LASER ALTIMETER.RADAR		Specified in ESAG02 documentation. Specified in ESAG02 documentation.
AMON		
AMSR		
AMSU ANAIS		
ANEMOMETER	Wind speed instrument	Specified in ESA CDB work statement for DAISEX.
AOTF	Acousto-Optic Tunable Filter	SEN2FLEX
APEX		
ASUR		
ATMOINSPECTOR	New nstrument name CHILD, database uses old name ATMOINSPECTOR	
ATSR2		
AUTOCHEM	Chemical data assimilation by UCAMB.CHEM	
AVHRR		
BAROMETER		Specified in ESA CDB work statement for DAISEX.
BB4		
BLACKBODY.EVEREST.1000	Calibration source for IR thermometer	Specified in ESA CDB work statement for DAISEX. MDB 20040228: Should not refer to instrument/location in DATA_SOURCE NILU 20040318: Already common as extension (after first dot), like in UVVIS.BREWER,
	Biospherical Multiband Profiler for	PHOTOMETER.PERKINELMER, and as entire name for scientific, "one-off" instruments or models.
BMP	Subsurface Ed/Lu and R measurements	
BUCKET.EVAPORIMETRIC		Specified in ESA CDB work statement for DAISEX.
BUOY.SST.DRIFTER	Sea Surface temperature buoy, drifting	
BUOY.SST.FIXED	Sea Surface temperature buoy, fixed position	
BUOY.TAO	Tropical Atmosphere Ocean Buoy	
CAESR		
		SEN2FLEX
		SEN2FLEX
CASI		

DATA_SOURCE (Instrument Type)	Comment	Debate
CASI3	Airborne hyperspectral scanner, 400-1050 nm	SEN2FLEX
CCM-200	Chlorophyll Content Meter	SEN2FLEX
CEILOMETER	· ·	
CH4TDL		
CHLOROPHYLL.FLUORESCENCE.PR OFILER	Chlorophyll Fluorescence Profiler	
CHRIS.PROBA	Compact high resolution imaging spectrometer on PROBA satellite	SEN2FLEX
COPAS		
CRYOSAMPLER		
CTD		
CYCLOMETER		
CYTOMETERS		
		Specified in ESA CDB work statement for DAISEX.
		MDB 20040228: Too generic
DATALOGGER.CR10		NILU 20040318: The real sources vould be VOLTMETER, GPS, etc. (also generic). The DATALOGGER is often the most tangible source for a group of diverse signals logged during a mission.
		The source SHOULD be as generic as possible. In addition we have suggested a specific extension to identify one of several logger types used in the same campaign.
		Specified in ESA CDB work statement for DAISEX.
		MDB 20040228: Too generic
DATALOGGER.CR500		NILU 20040318: The real sources vould be VOLTMETER, GPS, etc. (also generic). The DATALOGGER is often the most tangible source for a group of diverse signals logged during a mission. The source SHOULD be as generic as possible. In addition we have suggested a specific extension to identify one of several logger types used in the same campaign.
DESCARTES		
		Specified in ESA CDB work statement for DAISEX.
DAIS7915	Digital Airborne Imaging Spectrometer, 79 channels 400nm to 12.3um	MDB 20040228: Commercial name? What is the physical basis?
		NILU 20040318: Could change name to SPECTROMETER.DAIS7915. Commercial names are commonly used elsewhere in these metadata.
ECMWFMODEL.GOMOS		
ECMWFMODEL.MIPAS		
ECMWFMODEL.SCIAMACHY		
ECOC		
ELHYSA		Specified in ESA CDB work statement for DAISEX.
		DAISEX. MDB 20040228: BOX.1 not allowed
EMISSIVITY.BOX.1	Thermal remote sensing unit	NILU 20040318: Correct comment, could use EMISSIVITY.BOX, and leave the 1 and 2 to the last element in the naming convention in 4.2.5. If NILU has 2 emissivity boxes, they would be named EMISSIVITY.BOX_NILU001 and EMISSIVITY.BOX_NILU002.

DATA_SOURCE	Comment	Debate
(Instrument Type)	Comment	
		Specified in ESA CDB work statement for DAISEX.
		MDB 20040228: BOX.1 not allowed
EMISSIVITY.BOX.2	Global change unit	NILU 20040318: Correct comment, could use EMISSIVITY.BOX, and leave the 1 and 2 to the last element in the naming convention in 4.2.5. If NILU has 2 emissivity boxes, they would be named EMISSIVITY.BOX_NILU001 and EMISSIVITY.BOX_NILU002.
ESAR	Expirimental multi-frequency, dual- polarisation SAR, designed for medium-sized turboprop aircraft.	
FAR.IR.INTERFEROMETER	Far Infrared Interferometer	
FIELSPEC.PRO.FR	Solar irradiance direct component	SEN2FLEX
FILTRATION		
FIRS2		
FISH	Airborne alpha-Lyman Hygrometer (balloon)	
FLUORIMETER FOZAN		
FSSP		
FTIR	Infrared Fourier Transform Spectrometer	
FTS	Fourier Transform Spectrometer (UV + IR)	
GALAI	Calibration source ULP GALAI 204-P	SEN2FLEX
GASCOD		
GOME	ESA ERS-2 satellite instrument	
GOME2		
GOMOS	only to be used for non-measurement data like for example the averaging kernels that are derived from theoretical analysis	
GONIOMETER	Instrument for angle measurements	Specified in ESA CDB work statement for DAISEX.
GPS	Global Positioning System receiver	Specified in ESA CDB work statement for DAISEX. Specified in ESAG02 documentation
GPS.AIR1	Trimble airborne GPS receiver on forward antenna in ESAG02	MDB 20040228: Not yet evaluated. NILU 20040318: Extended info now in metadata. May drop the .AIRx part, and add the internal serial number after the owner isntitution acronym. The comments would then need to be entered in each file, instead of in the central metadata.
GPS.AIR2	Ashtec airborne GPS receiver on forward antenna in ESAG02	Specified in ESAG02 documentation MDB 20040228: Not yet evaluated. NILU 20040318: Extended info now in metadata. May drop the .AIRx part, and add the internal serial number after the owner isntitution acronym. The comments would then need to be entered in each file, instead of in the central metadata.
GPS.AIR3	Javad airborne GPS receiver on aft antenna in ESAG02	Specified in ESAG02 documentation MDB 20040228: Not yet evaluated. NILU 20040318: Extended info now in metadata. May drop the .AIRx part, and add the internal serial number after the owner isntitution acronym. The comments would then need to be entered in each file, instead of in the central metadata. Specified in ESAG02 documentation
GRAVIMETER.LCR	Airborne gravimeter. Primary LCR data and auxiliary data (platform stabilization, etc) logged on laptop during ESAG02	MDB 20040228: Not yet evaluated.
HAGAR		

Instrument Type)         Comment         Debai           HALOE         HALOE         HALOE         HALOE         HALOS	2
HALOX       HIRDLS         HIRDLS       HPLC         HUMIDITY.SENSOR       NILU ECMWF T106 Analysis extraction data on isobaric model levels         HY2P       NILU ECMWF T106 Analysis extraction data on isentropic model levels         HY2TH       NILU ECMWF T106 Analysis extraction data on isentropic model levels         HYQROSCAT       Backscattering measurements         HYGROMETER       Relative humidity       Specified in ESA CDB in DAISE         HYMAP       HyMap Imaging Spectrometer, whisk-broom scanner, 400nm to 2500 nm in 125 bands       NILU 20040328: CC SPECTROMETE         IMU       Inertial Measurement Unit       MDB 20040228: NILU 20040318: Descrifield in ESAG02         INU       Inertial Navigating System       MDB 20040228: NILU 20040318: Descrifield         INS       Inertial Navigating System       MDB 20040228: NILU 20040318: Descrifield         INS       Inertial Navigating System       MDB 20040228: NILU 20040318: Descrifield         INS,H764G       Honeywell H764-G EGI (inertial navigation system)       MDB 20040228: NILU 20040318: Descrifield         IRRADIANCE.SENSOR       Improved Strat. And Mesos. Sounder aboard UARS       NILU 20040318: Descrifield         ISAR       Infrared Sea surface temperature Autonomous Radiometer       Defined under CalVA 200403         ISAR       Infrared Sea surface temperature Autonomous Radiometer       Defined unde	6
HIRDLS       HPLC         HPLC       HUMIDITY.SENSOR         HVX2P       NILU ECMWF T106 Analysis extraction data on isobaric model levels         HY2TH       NILU ECMWF T106 Analysis extraction data on isentropic model levels         HYOROSCAT       Backscattering measurements         HYGROMETER       Relative humidity       Specified in ESA CDB to DAISE         HYMAP       HyMap Imaging Spectrometer, whisk-broom scanner, 400nm to 2500 nm in 126 bands       NILU 20040328: Cc SPECTROMETE         IMU       Inertial Measurement Unit       NILU 20040328: Cc SPECTROMETE         IMU       Inertial Measurement Unit       MDB 20040228: NILU 20040318: Descr field.         INS       Inertial Navigating System       MDB 20040228: NILU 20040318: Descr field.         INS       Inertial Navigating System       MDB 20040228: NILU 20040318: Descr field.         INS.H764G       Honeywell H764-G EGI (inertial navigation system)       MDB 20040228: NILU 20040318: Descr field.         IRRADIANCE.SENSOR       Improved Strat. And Mesos. Sounder aboard UARS       NILU 20040318: Descr field.         ISAR       Infrared Sea surface temperature Autonomous Radiometer       Defined under CalV 200403         ISAR       Infrared Sea surface temperature Autonomous Radiometer       Defined under CalV 200403         ISAR       Laf       Leaf Area Index measurements       Defined und	
HPLC       HUMIDITY.SENSOR         HVXP       NILU ECMWF T106 Analysis extraction data on isobaric model levels         HY2P       NILU ECMWF T106 Analysis extraction data on isentropic model levels         HY2TH       NILU ECMWF T106 Analysis extraction data on isentropic model levels         HYDROSCAT       Backscattering measurements         HYGROMETER       Relative humidity       Specified in ESA CDB to DAISE         HYMAP       HyMap Imaging Spectrometer, whisk-broom scanner, 400nm to 2500 nm in 125 bands       NILU 20040328: Co SPECTROMETE         IMU       Inertial Measurement Unit       MDB 20040228:         IMU       Inertial Measurement Unit       MDB 20040228:         INS       Inertial Navigating System       MDB 20040228:         INS       Inertial Navigating System       MDB 20040228:         INS       Inertial Navigating System       MDB 20040228:         INS.H764G       Honeywell H764-G EGI (inertial navigation system)       MDB 20040228:         IRRADIANCE.SENSOR       Improved Strat. And Mesos. Sounder aboard UARS       MDB 20040228:         ISAR       Infrared Sea surface temperature Autonomous Radiometer       Defined under Cal/V 200403         ISAR       Infrared Sea surface temperature Autonomous Radiometer       Defined under Cal/V 200403         ILA       Leaf Area Index measurements       De	
HY2P         NILU ECMWF T106 Analysis extraction data on isobaric model levels           HY2TH         NILU ECMWF T106 Analysis extraction data on isentropic model levels           HYDROSCAT         Backscattering measurements           HYGROMETER         Relative humidity         Specified in ESA CDB to DAISE           HYMAP         HyMap Imaging Spectrometer, whisk-broom scanner, 400nm to 2500 nm in 125 bands         NILU 20040328: Cc SPECTROMETE           MU         Inertial Measurement Unit         MDB 20040228: NILU 20040318: Descr field.           INS         Inertial Measurement Unit         MDB 20040228: NILU 20040318: Descr field.           INS         Inertial Navigating System         MDB 20040228: NILU 20040318: Descr field.           INS         Inertial Navigating System         MDB 20040228: NILU 20040318: Descr field.           INS         Inertial Navigating System         MDB 20040228: NILU 20040318: Descr field.           INS.H764G         Honeywell H764-G EGI (inertial navigation system)         MDB 20040228: NILU 20040318: Descr field.           ISAMS         Improved Strat. And Mesos. Sounder aboard UARS         MDB 20040228: NILU 20040318: Descr field.           ISAR         Infrared Sea surface temperature Autonomous Radiometer         Defined under Cal/V 200403           LABS         Leaf Area Index measurements         Defined under Cal/V 200403           LAI         Leaf Area	
International system         on isobaric model levels           HY2TH         NILU ECMWF T106 Analysis extraction data on isentropic model levels           HYDROSCAT         Backscattering measurements           HYGROMETER         Relative humidity           HYMAP         Relative humidity           HYMAP         HyMap Imaging Spectrometer, whisk-broom scanner, 400nm to 2500 nm in 125 bands           MU         Inertial Measurement Unit           MU         Inertial Measurement Unit           INLU 20040318: Descr field.           INS         Inertial Navigating System           MDB 20040228:           INS         Inertial Navigating System           INS.H764G         Honeywell H764-G EGI (inertial navigation system)           IRRADIANCE.SENSOR         Improved Strat. And Mesos. Sounder aboard UARS           ISAR         Infrared Sea surface temperature Autonomous Radiometer           LEE         Leaf Area Index measurements           LABS         Leaf Area Index measurements           LABS         Leaf Area Index measurements           LABS         Leaf Area Index measurements           LAT         LEAF.CHAMBER.ANALYSER	
International construction on isentropic model levels         HYDROSCAT       Backscattering measurements         HYGROMETER       Relative humidity       Specified in ESA CDB in DAISE         HYMAP       HyMap Imaging Spectrometer, whisk-broom scanner, 400nm to 2500 nm in 125 bands       NILU 20040328: Cc. SPECTROMETE         IMU       Inertial Measurement Unit       MDB 20040328: Cc. SPECTROMETE       Specified in ESA GO2         IMU       Inertial Measurement Unit       MDB 20040318: Descrified in ESA GO2         INS       Inertial Navigating System       MDB 20040228: Cl. SPECIFIEd in ESA GO2         INS       Inertial Navigating System       MDB 20040228: Cl. SPECIFIEd in ESA GO2         INS       Inertial Navigating System       MDB 20040228: Cl. SPECIFIEd in ESA GO2         INS       Inertial Navigating System       MDB 20040228: Cl. SPECIFIEd in ESA GO2         INS.H764G       Honeywell H764-G EGI (inertial navigation system)       MDB 20040228: Cl. SPECIFIEd in ESA GO2         IRADIANCE.SENSOR       Improved Strat. And Mesos. Sounder aboard UARS       MDB 20040228: Cl. SPECIFIEd in ESA GO2         ISAR       Infrared Sea surface temperature Autonomous Radiometer       Defined under Cal/V 20040318: Descrifield         ISAR       Infrared Sea surface temperature Autonomous Radiometer       Defined under Cal/V 20040318: Descrifield         ISAR       Infrared Sea surface temperat	
HYGROMETER       Relative humidity       Specified in ESA CDB in DAISE.         HYMAP       HyMap Imaging Spectrometer, whisk-broom scanner, 400nm to 2500 nm in 125 bands       NILU 20040328: Constrained on the SA GDB in DAISE.         MU       Inertial Measurement Unit       NILU 20040328: Constrained on the SA GDB in SA CDB i	
HYGROMETER       Relative numinary       DAISE         HYMAP       HyMap Imaging Spectrometer, whisk-broom scanner, 400nm to 2500 nm in 125 bands       Specified in ESA CDB v         HYMAP       Inertial Measurement to 2500 nm in 125 bands       NILU 20040328: Cd         IMU       Inertial Measurement Unit       MDB 20040228:         IMU       Inertial Measurement Unit       MDB 20040228:         INS       Inertial Navigating System       MDB 20040228:         INS.H764G       Honeywell H764-G EGI (inertial navigation system)       MDB 20040228:         INS.H764G       Improved Strat. And Mesos. Sounder aboard UARS       NILU 20040318: Descrifield.         IRTDL       Infrared Sea surface temperature Autonomous Radiometer       NILU 20040318: Descrifield.         ISAMS       Infrared Sea surface temperature Autonomous Radiometer       Defined under Cal/V 200403         LABS       LaBS       Defined under Cal/V 200403       Leaf Area Index measurements       Defined under Cal/V 200403         LABS       LAI       Leaf Area Index measurements       Defined under Cal/V 200403       LOAISE       DAISE	
HYMAP       HyMap Imaging Spectrometer, whisk-broom scanner, 400nm to 2500 nm in 125 bands       DAISE.         INU       Inertial Measurement Unit       NILU 20040328: Co. SPECTROMETE         IMU       Inertial Measurement Unit       MDB 20040228: NILU 20040318: Descrified in ESAG02         IMU       Inertial Measurement Unit       MDB 20040228: NILU 20040318: Descrified.         INS       Inertial Navigating System       MDB 20040228: NILU 20040318: Descrified.         INS       Inertial Navigating System       MDB 20040228: NILU 20040318: Descrified.         INS.H764G       Honeywell H764-G EGI (inertial navigation system)       MDB 20040228: NILU 20040318: Descrified.         INS.H764G       Honeywell H764-G EGI (inertial navigation system)       MDB 20040228: NILU 20040318: Descrified.         IRRADIANCE.SENSOR       Improved Strat. And Mesos. Sounder aboard UARS       NILU 20040318: Descrified.         ISAR       Infrared Sea surface temperature Autonomous Radiometer       NILU 20040318: Descrified.         IUE       Infrared Sea surface temperature Autonomous Radiometer       Defined under Cal/V 200403         LABS       Leaf Area Index measurements       Defined under Cal/V 200403         LABS       Leaf Area Index measurements       Defined in ESA CDB 1 DAISE         LCTF       Portable infrared gas analyzer (model LCA-4 ADC Ltd.)       Specified in ESA CDB 1	K.
INU       Inertial Measurement Unit       Specified in ESAG02         IMU       Inertial Measurement Unit       MDB 20040228:         INLU 20040318: Descr       Field.         Specified in ESAG02       MDB 20040228:         INS       Inertial Navigating System       MDB 20040228:         INS       Inertial Navigating System       MDB 20040228:         INS.H764G       Honeywell H764-G EGI (inertial navigation system)       MDB 20040228:         INS.H764G       Honeywell H764-G EGI (inertial navigation system)       MDB 20040228:         IRRADIANCE.SENSOR       Improved Strat. And Mesos. Sounder aboard UARS       NILU 20040318: Descr         ISAR       Improved Strat. And Mesos. Sounder aboard UARS       NILU 20040318: Descr         ISAR       Infrared Sea surface temperature Autonomous Radiometer       Defined under Cal/V 200403         LAB       Leaf Area Index measurements       Defined under Cal/V 200403         LABS       Portable infrared gas analyzer (model LCA-4, Specified in ESA CDB UASE)       DAISE         LCTF       Portable infrared gas analyzer (model LCA-4, Specified in ESA CDB UASE)       DAISE	κ.
IMU     Inertial Measurement Unit     MDB 20040228: NILU 20040318: Descrifield.       INS     Inertial Navigating System     Specified in ESAG02       INS     Inertial Navigating System     MDB 20040228: NILU 20040318: Descrifield.       INS.H764G     Honeywell H764-G EGI (inertial navigation system)     Specified in ESAG02       INS.H764G     Honeywell H764-G EGI (inertial navigation system)     MDB 20040228: NILU 20040318: Descrifield.       IRRADIANCE.SENSOR     Improved Strat. And Mesos. Sounder aboard UARS     MDB 20040228: NILU 20040318: Descrifield.       ISAMS     Improved Strat. And Mesos. Sounder aboard UARS     Infrared Sea surface temperature Autonomous Radiometer       IUE     Infrared Sea surface temperature Autonomous Radiometer     Defined under Cal/V 200403       LAI     Leaf Area Index measurements ADC Ltd.)     Defined in ESA CDB v DAISE       LCTF     OPTIADE Infrared gas analyzer (model LCA-4, ADC Ltd.)     Securit of ADC Ltd.)	R.HYMAP ?
IMU       Inertial Measurement Unit       NILU 20040318: Descr field.         INS       Inertial Navigating System       MDB 20040228:         INS       Inertial Navigating System       NILU 20040318: Descr field.         INS.H764G       Honeywell H764-G EGI (inertial navigation system)       Specified in ESAG02         INS.H764G       Honeywell H764-G EGI (inertial navigation system)       MDB 20040228:         IRADIANCE.SENSOR       Honeywell H764-G EGI (inertial navigation system)       MDB 20040228:         IRADIANCE.SENSOR       Improved Strat. And Mesos. Sounder aboard UARS       NILU 20040318: Descr field.         ISAR       Infrared Sea surface temperature Autonomous Radiometer       Defined under Cal/V 200403         IJE       LAI       Leaf Area Index measurements       Defined under Cal/V 200403         LAI       Leaf Area Index measurements       Defined under Cal/V 200403         LEAF.CHAMBER.ANALYSER       Portable infrared gas analyzer (model LCA-4, Specified in ESA CDB of ADC Ltd.)       SEN2FL	
INS       Inertial Navigating System       Specified in ESAG02         INS       Inertial Navigating System       MDB 20040228:         NILU 20040318: Descr field.       NILU 20040318: Descr field.         INS.H764G       Honeywell H764-G EGI (inertial navigation system)       Specified in ESAG02         INS.H764G       Honeywell H764-G EGI (inertial navigation system)       MDB 20040228:         IRRADIANCE.SENSOR       MDB 20040228:       NILU 20040318: Descr field.         IRTDL       Improved Strat. And Mesos. Sounder aboard UARS       NILU 20040318: Descr field.         ISAR       Improved Strat. And Mesos. Sounder aboard UARS       Defined under Cal/V 200403         ISAR       Leaf Area Index measurements       Defined under Cal/V 200403         LAI       Leaf Area Index measurements       Defined under Cal/V 200403         LEAF.CHAMBER.ANALYSER       Portable infrared gas analyzer (model LCA-4, Specified in ESA CDB 1 DAISE         LCTF       SEN2FL	
INS Inertial Navigating System MDB 20040228: NILU 20040318: Descr field. Specified in ESAG02 MDB 20040228: Specified in ESAG02 MDB 20040228: MDB 20040228: NILU 20040318: Descr field. IRRADIANCE.SENSOR IRTDL IRRADIANCE.SENSOR IRTDL ISAMS Improved Strat. And Mesos. Sounder aboard UARS ISAR Infrared Sea surface temperature Autonomous Radiometer IUE LABS LAI Leaf Area Index measurements Defined under Cal/V 200403 LEAF.CHAMBER.ANALYSER Portable infrared gas analyzer (model LCA-4, ADC Ltd.) Specified in ESA CDB V ADC Ltd.) SEN2FL	
INS Inertial Navigating System NILU 20040318: Descr field. Specified in ESAG02 INS.H764G Honeywell H764-G EGI (inertial navigation system) NILU 20040318: Descr field. NILU 20040318: Descr field. NIL	
INS.H764G Honeywell H764-G EGI (inertial navigation Specified in ESAG02 Honeywell H764-G EGI (inertial navigation System) NILU 20040228: NILU 20040318: Descr field. IRTDL INProved Strat. And Mesos. Sounder aboard UARS ISAR Infrared Sea surface temperature Autonomous Radiometer IUE LABS ILEAF.CHAMBER.ANALYSER Portable infrared gas analyzer (model LCA-4, Specified in ESA CDB V ADC Ltd.) SEN2FL	
INS.H764G system) NILU 20040318: Descr field. IRRADIANCE.SENSOR IRTDL ISAMS Improved Strat. And Mesos. Sounder aboard UARS ISAR Infrared Sea surface temperature Autonomous Radiometer IUE LABS LAI Leaf Area Index measurements Defined under Cal/V 200403 LEAF.CHAMBER.ANALYSER Portable infrared gas analyzer (model LCA-4, Specified in ESA CDB v ADC Ltd.) DAISE.	documentation
IRRADIANCE.SENSOR     field.       IRTDL     Improved Strat. And Mesos. Sounder aboard UARS       ISAMS     Improved Strat. And Mesos. Sounder aboard UARS       ISAR     Infrared Sea surface temperature Autonomous Radiometer       IUE     Improved Strat. And Mesos. Sounder aboard UARS       LABS     Infrared Sea surface temperature Autonomous Radiometer       LAI     Leaf Area Index measurements       LEAF.CHAMBER.ANALYSER     Portable infrared gas analyzer (model LCA-4, Specified in ESA CDB V ADC Ltd.)       LCTF     SEN2FL	What is it?
IRTDL       Improved Strat. And Mesos. Sounder aboard UARS         ISAMS       Improved Strat. And Mesos. Sounder aboard UARS         ISAR       Infrared Sea surface temperature Autonomous Radiometer         IUE       Improved Strat. And Mesos. Sounder aboard UARS         LABS       Improved Strat. And Mesos. Sounder aboard UARS         LAI       Leaf Area Index measurements         LEAF.CHAMBER.ANALYSER       Portable infrared gas analyzer (model LCA-4, Specified in ESA CDB V ADC Ltd.)         LCTF       SEN2FL	ption in Comment
ISAMS Improved Strat. And Mesos. Sounder aboard UARS ISAR Infrared Sea surface temperature Autonomous Radiometer IUE LABS Defined under Cal/V LAI Leaf Area Index measurements Defined under Cal/V 200403 LEAF.CHAMBER.ANALYSER Portable infrared gas analyzer (model LCA-4, Specified in ESA CDB v ADC Ltd.) DAISE,	
ISAMS     UARS       ISAR     Infrared Sea surface temperature Autonomous Radiometer       IUE     IUE       LABS     Defined under Cal/V 200403*       LAI     Leaf Area Index measurements       LEAF.CHAMBER.ANALYSER     Portable infrared gas analyzer (model LCA-4, Specified in ESA CDB N ADC Ltd.)       LCTF     SEN2FL	
ISAR     Autonomous Radiometer       IUE     IUE       LABS     Defined under Cal/V       LAI     Leaf Area Index measurements       LEAF.CHAMBER.ANALYSER     Portable infrared gas analyzer (model LCA-4, Specified in ESA CDB NADC Ltd.)       LCTF     SEN2FL	
LABS     Defined under Cal/V       LAI     Leaf Area Index measurements     Defined under Cal/V       LEAF.CHAMBER.ANALYSER     Portable infrared gas analyzer (model LCA-4, Specified in ESA CDB v       LCTF     DAISE.	
LAI Leaf Area Index measurements Defined under Cal/V 200403 LEAF.CHAMBER.ANALYSER Portable infrared gas analyzer (model LCA-4, Specified in ESA CDB v ADC Ltd.) DAISE.	
LEAF.CHAMBER.ANALYSER Portable infrared gas analyzer (model LCA-4, Specified in ESA CDB v ADC Ltd.) DAISE.	
LCTF ŚEN2FL	vork statement for
LICOR1800UW Spectroradiometer for Subsurface Ed and Eu Measurements 200403	al, not used by 18.
Specified in ESA CDB v DAISE	
LICOR.LAI.2000 Plant Canopy Analyser, non-destructive Leaf What is the physical Area Index (LAI) measurements	
NILU 20040318: Comm use the LAI entry, and LAI-2000 name for comments in the	leave the LICOR the free-text
LIDAR.BACKSCATTER	
LIDAR.DIAL	
LIDAR.OLEX Airborne LIDAR (DLR Falcon)	

DATA_SOURCE	Comment	Debate
(Instrument Type)		
		Specified in ESAG02 documentation.
		MDB 20040228: Riegel is commercial name? What is the physical basis?
LIDAR.RIEGL	Riegl Scanning Lidar	NILU 20040318: Commercial names already common as extension (after first dot), like in UVVIS.BREWER, PHOTOMETER.PERKINELMER, and as entire name for scientific, "one-off" instruments or models.
LIDAR.RMR	Rayleigh-Mie-Raman Lidar	
LYSIMETER.HERBAL.CROP		Specified in ESA CDB work statement for DAISEX.
		MDB 20040228: Not yet evaluated
LYSIMETER.LIGNEOUS.CROP		Specified in ESA CDB work statement for DAISEX.
		MDB 20040228: Not yet evaluated
	Instrument for determining solubility, esp. the amount of water-soluble matter in soil. (http://www.wordreference.com/english/definit ion.asp?en=lysimeter)	Specified in ESA CDB work statement for DAISEX.
LYSIMETER.REFERENCE	A lysimeter is essentially a large, stainless steel box or cylinder which is filled with soil, open on the top, and closed at the bottom so all liquid that runs through it can be collected. (http://extoxnet.orst.edu/newsletters/n81_88. htm)	MDB 20040228: Explain NILU 20040318: Corrected spelling to English LYSIMETER, added explanatory references
LPMA	Balloon-borne experiment operated by LPMA	
MACSIMS		
MAERI		
MAS		
MERIS	only to be used for non-measurement data like for example the averaging kernels that are derived from theoretical analysis	SEN2FLEX adds MERIS data to this database
METEOSAT		
MICROWAVE.RADIOMETER		
MIPAS	only to be used for non-measurement data like for example the averaging kernels that are derived from theoretical analysis	
MIPAS.B	MIPAS on balloon	
MIPAS.STR	MIPAS on ?	
MISR		
MIR	Montgolfier InfraRed	
MLS		
MODIS MOPITT	Moderate ResolutionImaging Spectrometer EOS-TERRA Satellite Instrument	SEN2FLEX
MOPTI	Modular Optoelectronic Scanner (on IRS-P3)	
MSDOL	ACRI model	
MSDOL MSDOL.ATMOS	ACINI IIIOdei	
MSDOL.GOMOS		
MSDOL.MIPAS		
MSDOL.SCIAMACHY		
MSDOL.SMR		
MSX		
MVIRI		
OMI	Ozone satellite instrument	
OPC		
OPER		
OSIRIS		
OVID		
PARABOLA		
PHOTOMETER		
PHOTOMETER.CIMEL	Sun-photometer, sky radiance mostly applied to aerosol optical thickness	
PHOTOMETER.CIMEL.SEAPRISM	Sun-photometer, radiometric data of sea surface in visible and near infrared; water leaving radiance data	

DATA_SOURCE (Instrument Type)	Comment	Debate
PHOTOMETER.PERKINELMER		
PHOTOMETER.SUN		
PHOTOMETER.SUN.MICROTOPS.II		Specified in ESA CDB work statement for DAISEX.
PHOTOMETER.SUN.REAGAN		Specified in ESA CDB work statement for DAISEX.
PLANKTONNET		
PLUVIOMETER	Precipitation amount	Specified in ESA CDB work statement for DAISEX.
POAM3		
POLDER	POLarization and Directionality of Earth Reflectances, spectral bands at 443, 500, 550, 590, 670, 700, 720, 800, 864 nm	Created for Cal/Val, but not used by 20040318. Needed for DAISEX demo, December 2003
PROFILOMETER.PIN	Soil roughness measurements	Specified in ESA CDB work statement for DAISEX.
PSICAM		
PYGIOMETER		
PYRANOMETER		Created for Cal/Val, but not used by 20040318. Needed for DAISEX demo, December 2003
RADAR	Rain radar	
	Windprofiler, MST radar	
RADIANCE.SENSOR.UPWELLING		
RADIOMETER.BIOSPHERICAL		Specified in ESA CDB work statement for
RADIOMETER.IR.CIMEL	CIMEL 312-1, Channel 1: 8 - 13 um, Channel 2: 11.5 - 12.5 um, Channel 3: 10.5 - 11.5 um, Channel 4: 8.2 - 9.2 um. CIMEL 312-2 ASTER slightly different bands	DAISEX. NILU 20040328: Added .IR in name Use for 312-1 and 312-2, specify type in COMMENTS
RADIOMETER.IR	Infrared radiometer (thermometer) typically covering the 8 um to 14 um band.	Replaces RADIOMETER.IR.RAYTEK, RADIOMETER.IR.OMEGA, THERMOMETER.IR.EVEREST, THERMOMETER.IR.EVEREST.3400.4Z LC. SPECIFY TYPE IN COMMENTS
RADIOMETER.SIMBADA		
RADIOMETER.SATLANTIC		
RADIOMETER.TRIOS	Radiometer UV-A / UV-B / PAR, 280 nm to 720 nm	Created and used for Cal/Val. Also specified for DAISEX
RAMSES	Hyperspectral Profiler for Subsurface Ed/Lu and R measurements	Created for Cal/Val, but not used by 20040318. May be identical to the Trios Radiometer? http://www.trios.de/start.html
REFLECTOMETER	For hydric soil content	Specified in ESA CDB work statement for DAISEX.
ROSIS	Reflective Optics System Imaging Spectrometer, compact airborn, 84 bands in spectral mode, 32 bands in imaging mode from 430nm to 850nm	Specified in ESA CDB work statement for DAISEX.
SABER		
SAFIREA		
SAGE2		
SAGE3		
SALOMON SAMPLE.GAS		
SAMPLE.LIQUID		
SATLANTICSENSOR		
SAW		
SBUV2		
SCIAMACHY	only to be used for non-measurement data like for example the averaging kernels that are derived from theoretical analysis	
SCINTILLOMETER		
	Tunable Diode Laser Spectrometer	
SEA.ATM.STATE SECCHIDISC	placeholder for MAVT aux info	
SIMBAD		
SIOUX		

DATA_SOURCE (Instrument Type)	Comment	Debate
SISTER		
SMR		
SMSR	SeaWiFS Multichannel Surface Reference	
SOAP		
SODAR SOLSPEC	Windprofiler, sonar principle	
SOLSFICE2		
SONDE.BACKSCATTER		
		Specified in ESA CDB work statement for DAISEX.
SONDE.AIR	AS-1C-PTH	MDB 20040228: Same as SONED.PTU?
		NILU 20040318: Wright - there seems to be no distincion between the PTH and PTU terms.
SONDE.O3	Like Vaisala RS80 ozone	Created and used for Cal/Val. Also specified for DAISEX
SONDE.PTU	PTU sonde, Pressure, Temperature, Humidity (also sometimes referred to as PTH sonde). Carried by balloon, or used as drop sonde. Like Vaisala RS80 radiosonde series.	Created and used for Cal/Val. Also specified for DAISEX
SPAD	Use for SPAD-502, etc (Chlorophyll Content Meter	
SPECTRALON	Reference panel. Spectralon is the commercial name for the reflective covering material.	Specified in ESA CDB work statement for DAISEX.
SPECTROMETER		Specified in ESA Cal/Val (all Cal/Val files could have used SPECTROMETER.IR), also needed for DAISEX demo in CDB
SPECTROPHOTOMETER		
SPECTRORADIOMETER		Specified in ESA CDB work statement for
SPECTRORADIOMETER.OL754.PMT	Optronics Spectroradiometer with PMT monochromator, 200nm - 800 nm	DAISEX. MDB 20040228: What is OL754 NILU 20040318: Changed from OL754 to OL754.PMT. OL754 is the instrument commercial name, PMT the monochromator type.
SPECTRORADIOMETER.LICOR1800	Li-Cor Spectroradiometer with PMT monochromator, 300 nm to 1100 nm range, 6 nm bandwidth.	NILU 20040318: Li-Cor 1800 is the company and instrument commercial name, PMT the monochromator type.
SPECTRORADIOMETER.GER1500	Portable spectroradiometer 350 nm - 1050 nm in 512 channels (http://www.ger.com/)	Specified in ESA CDB work statement for DAISEX. MDB 20040228: What is GER NILU 20040318: Corrected from RADIOMETER to SPECTRORADIOMETER. GER is the company name, GER 1500 the instrument name
SPECTRORADIOMETER.GER2600	Portable spectroradiometer 350 nm - 2500 nm in 640 channels (http://www.ger.com/)	Specified in ESA CDB work statement for DAISEX. MDB 20040228: What is GER NILU 20040318: Corrected from RADIOMETER to SPECTRORADIOMETER. GER is the company name, GER 2600 the instrument name

DATA_SOURCE (Instrument Type)	Comment	Debate
		Specified in ESA CDB work statement for DAISEX.
SPECTRORADIOMETER.GER3700	Portable spectroradiometer 350 nm - 2500 nm in 704 channels (http://www.ger.com/)	MDB 20040228: What is GER
		NILU 20040318: GER is the company name, GER 3700 the instrument name
SPEXTUBE		
SPIRALE		
SPMR	SeaWiFS Profiling Multichannel Radiometer	
SSBUV		
SSC		
SSM		
SUSIM		
TDR	Time Domain Reflectometry, Tektronics Cable tester 1502C or similar	
TES		
THERMOCOUPLE.TYPEK	Type K element	Requested for the Sparc2004 campaign
THERMOMETER		Specified in ESA CDB work statement for DAISEX.
тм	Thematic Mapper, Multispectral scanning radiometer on Landsat	SEN2FLEX
TOMS		
TOVS		
TRIOS	Radiance-Irradiance Spectrometer	
TRIPLE		
ТҮСНО		
UNIFIEDMODEL.GOMOS	UK Met Office Unified Model	
UNIFIEDMODEL.MIPAS	UK Met Office Unified Model	
UNIFIEDMODEL.SCIAMACHY	UK Met Office Unified Model	
UVVIS	UV-visible spectrometer	
UVVIS.AMAXDOAS	Airborne DOAS, Cooperation between Universities of Bremen and Heidelberg	
UVVIS.BREWER		
UVVIS.DOAS		
UVVIS.DOBSON		
UVVIS.FOX		
UVVIS.GUV		
UVVIS.NILUV		
UVVIS.OFFAXIS		
UVVIS.SAOZ		
VEGETATION		

# A4.2.6 DATA\_TYPE

The Global Attribute **DATA\_TYPE** specifies the data time resolution and the data product level. The identifiers are **concatenated into one field**.

Type:	STRING, maximum 2 characters
Format:	Time Scale Code + Data Level Code
Entry:	Single concatenated entry
Example:	DATA_TYPE = H2 is hourly level 2 data

 Table 4.2.6a: Time Scale Codes to construct the DATA\_TYPE attribute entry.

 The attribute entry is built by concatenating the Time Scale Code with a Data Level Code.

DATA_TYPE (Time Scale Code)	Comment
D	Daily
Н	Hourly
Μ	Minutes
S	Seconds
0	Other

Table 4.2.6b:
 Data Level Codes to construct the DATA\_TYPE attribute entry.

 The attribute entry is built by concatenating the Time Scale Code with a Data Level Code.

DATA_TYPE (Data Level Code)	Comment
0	Reformatted, time-ordered instrument data
1	Geolocated, radiometrically and/or spectrally calibrated instrument data
2	Extracted geolocated geophysical data
3	Added-value/derived geophysical data, typically gridded data
4	Assimilated geophysical data

## A4.2.7 DATA\_VARIABLES

The Global Attribute **DATA\_VARIABLES** lists the variables, such as the chemical compounds or physical parameters, found in the current data file. This entry contains one field for each variable. Each field consists of the variable name, the variable mode and the variable descriptor (underscore separated). DATETIME, ALTITUDE, LATITUDE and LONGITUDE variables are normally modeless. All other parameters should preferably have a mode, but it is not mandatory. The descriptor is used only when required. Some entries may be subdivided by dots where required (but only in the exact manner stated in the Table 4.2.7 a, b, or c below).

The variable **name** is a basic declaration of the measurable described in the dataset, i.e. the physical property of the measurement subject that is measured or computed by a model. The name includes the chemical or physical identification of the measurement subject. A typical example of a variable name is the concentration of ozone:

#### O3.CONCENTRATION

Stringent naming criteria apply to those **independent variables that specify geolocation**. Every datafile must contain a specification of geolocation in four dimensions. In addition to the DATETIME variable, latitude, longitude and a vertical geolocation parameter are mandatory.

• The vertical geolocation should be expressed as ALTITUDE or DEPTH.

• If ALTITUDE is not available, acceptable substitutes are PRESSURE and ALTITUDE.GPH (Geo-Potential Height).

The geolocation provided should specify the location where the measurement variables are sampled (when possible). Only in the event that this information cannot be provided is it acceptable to provide the instrument location with auxiliary information that allows to derive the location of the sampling. In this case the label ".INSTRUMENT" is to be appended to the geolocation parameters. For example:

LATITUDE.INSTRUMENT; LONGITUDE.INSTRUMENT; ALTITUDE.INSTRUMENT.

ATTENTION		
The mo	ode and the descriptor parts discussed below do not apply to the geolocation variables.	
ACCEI	PTABLE COMBINATIONS OF MANDATORY DATA	
2	1. DATETIME; ALTITUDE; LATITUDE; LONGITUDE	
2.	DATETIME; ALTITUDE.GPH; LATITUDE; LONGITUDE	
:	3. DATETIME; PRESSURE; LATITUDE; LONGITUDE	
	4. DATETIME; DEPTH; LATITUDE; LONGITUDE	
5. DATI	ETIME; ALTITUDE.INSTRUMENT; LATITUDE.INSTRUMENT; LONGITUDE.INSTRUMENT	
	(Please provide relevant auxiliary parameters)	
6. DA	TETIME; DEPTH.INSTRUMENT; LATITUDE.INSTRUMENT; LONGITUDE.INSTRUMENT	
	(Please provide relevant auxiliary parameters)	

The **mode** is the context in which the entity is described and should normally be decleared. The mode should contain the information on the measurement method that can lead to differences when comparing with other methods to observe the same quantity. Exceptions are those categories of differences that are already present elsewhere in the metadata, for example the REMOTE.SENSING data are already distinguished from SAMPLE or INSITU in the entry DATA\_DISCIPLINE. We may construct several examples compliant with tables 4.2.7a and 4.2.7b where we add typical modes to the ozone variable name:

> O3.COLUMN\_SLANT.SOLAR O3.COLUMN\_VERTICAL.SOLAR

**Descriptors** are needed only when a property is variable over the dataset. As an example, the descriptor DETECTIONLIMIT is used to construct a variable that

contains the changing detection limits for a series of measurements. A constant detection limit (or any other static, descriptive information) should be specified in a comment (see sections VAR\_DESCRIPTION and VAR\_NOTES), and not as a descriptor variable. The descriptor is added only to construct auxiliary variables that describe some particular property of a primary variable (such as the last variable entry H2O\_COLUMN\_ERROR in the example below). We can create additional examples using the ozone + mode examples above:

O3.COLUMN\_ SLANT.SOLAR\_ UNCERTAINTY.STDEV O3.COLUMN\_ VERTICAL.SOLAR\_UNCERTAINTY.STDEV

## NOTE

The descriptor is not intended to distinguish subsets of a dataset. Such distinctions should be made by providing additional dependent or independent parameters, as outlined in the following examples.

The ozone column obtained by SAOZ measurements are traditionally distinguished in two subsets: measurements at dawn and measurements at dusk. The solar azimuth angle is the parameter is the relevant basis for distinction of these measurements and should be provided together with every measurement of the ozone column.

Irradiance measurements are often performed at specific wavelengths. Wavelength should therefore be an independent parameter if values at more than one wavelength are reported

Water samples are often performed at three depths with optical thickness parameter (DEPTH.SECCHI) 0, 0.5 and 1.0 respectively. Parameters retrieved from these samples and the optical thickness parameter should all be reported as functions of the independent parameter DEPTH.

Variable names, modes, descriptors and units are case sensitive. Please observe the exact capitalisation given in the tables below.

## **ATTENTION**

The combination of a variable name, mode and descriptor must be unique. If the exact combination you need is not yet listed in the table, please contact the authors of this metadata document to declare the combination and assign an appropriate default measurement unit.

STRING			
Variable name_Variable mode_Variable descriptor			
Multiple semicolon separated fields (each field constructed			
according to the format above)			
DATA_VARIABLES = DATETIME; LATITUDE; LONGITUDE;			
ALTITUDE; O3.CONCENTRATION_VERTICAL.SOLAR;			
H2O.COLUMN_VERTICAL.SOLAR;			
H2O.COLUMN_VERTICAL.SOLAR_ERROR			

Table 4.2.7a:	Allowed DATA_VARIABLES (combinations of Variable Name,	
Variable Mode and Variable Descriptor).		

DATA VARIABLES	_	
(Variable Name)	Comment	Debate
ABSORPTION.COEFFICIENT		
ACCELLERATION.LINEAR	Use with modesX, Y or Z	Indicated in ESAG02 documentation
ACCELLERATION.ANGULAR	Use with modes PITCH, ROLL or YAW	Indicated in ESAG02 documentation
AEROSOL.BACKSCATTER.COE	Use with modes FITCH, ROLL OF FAW	
FFICIENT	Aerosol/cloud backscatter coefficient	
AEROSOL.BACKSCATTER.RAT	Aerosol/cloud Backscatter Ratio	
AEROSOL.COLOUR.RATIO		
AEROSOL.COLUMN		
AEROSOL.CONCENTRATION	Aerosol/cloud	
AEROSOL.DEPOLARIZATION.R ATIO	Aerosol/cloud Depolarization Ratio	
AEROSOL.EPSILON		
AEROSOL.EXTINCTION.COEFF	Aerosol/cloud Extinction Coefficient	
AEROSOL.EXTINCTION.RATIO	Aerosol/cloud Extinction Ratio	
AEROSOL.LIDAR.RATIO	Aerosol/cloud extinction coefficient over	
AEROSOL.LIDAR.RATIO	backscatter coefficient	
AEROSOL.OPTICAL.DEPTH	Aerosol/cloud Optical Depth	
AIR.CONCENTRATION	Air density	
AIR.MASS.FACTOR		
ALBEDO		
ALTITUDE	(Modeless)	
ALTITUDE.GPH	Geopotential height	
ALTITUDE.INSTRUMENT	Altitude of the instrument (Modeless)	
ALTITUDE.SURFACE	Altitude of Lake Surface	
ANGLE	May be used with modes AZIMUTH and ZENITH, and sometimes with descriptor OFFSET, START, END, MEAN, DELTA or DELTA2CAL.MEAN	Indicated in DAISEX documentation. See file /GCUDATA/ANGLES.TXT in archive http://io.uv.es/projects/daisex/database/DB- Daisex99/Temperature_99.zip
ANGLE.CORSP	Corresponding angle, corrected for magnetic declination from geographical north. May be used with modes AZIMUTH and ZENITH, and sometimes with descriptor OFFSET, START, END, MEAN, DELTA or DELTA2CAL.MEAN	Indicated in DAISEX documentation. See file /GCUDATA/ANGLES.TXT in archive http://io.uv.es/projects/daisex/database/DB- Daisex99/Temperature_99.zip
ANGLE.ALA	Average Leave Inclination Angle in degrees	
ANGLE.LUNAR		
ANGLE.SOLAR		
ANGLE.STELLAR		
ANGLE.VIEW	View Angle, Line of Sight Angle	
ATMOSPHERIC.TRANSMISSIO		
N		
ATTITUDE.PITCH	Instrument attitude relative to global or platform coordinate system	NILU 20040324: May need to combine with mode to describe if we reference a local platform coordinate system or a global coordinate system. Therefore include PITCH in the name instead of as a mode.

DATA_VARIABLES	Comment	Debate
(Variable Name)		
ATTITUDE.ROLL	Instrument attitude relative to global or platform coordinate system	NILU 20040324: May need to combine with mode to describe if we reference a local platform coordinate system or a global coordinate system. Therefore include ROLL in the name instead of as a mode.
ATTITUDE.YAW	Instrument attitude relative to global or platform coordinate system	NILU 20040324: May need to combine with mode to describe if we reference a local platform coordinate system or a global coordinate system. Therefore include YAW in the name instead of as a mode.
B.PHASE.FUNCTION BACKSCATTERING.COEFFICIE NT		
BAROMETRIC.PRESSURE		
BEAM.ATTENUATION.COEFFIC		
BEAM.POSITION	Platform stabilisation data for ESAG0. Combine with mode X, Y, Z, PITCH, ROLL YAW if appropriate.	Indicated in DAISEX documentation for LCR gravimetry.
BIOMASS.DRY		SEN2FLEX
BIOMASS.WET	Placebod porticle abacentics	SEN2FLEX
BPA Br.COLUMN	Bleached particle absorption	
Br.CONCENTRATION		
Br2.COLUMN		
Br2.CONCENTRATION		
BrCI.COLUMN		
BrCI.CONCENTRATION		
BrO.CONCENTRATION BrONO.COLUMN		
Brono.concentration		
BrONO2.COLUMN		
BrONO2.CONCENTRATION		
C2H2.COLUMN		
C2H2.CONCENTRATION	Acetylene	
C2H6.COLUMN C2H6.CONCENTRATION	Ethane	
CFC11.COLUMN	Eulane	
CFC11.CONCENTRATION	CFC11 == CFCl3	
CFC12.COLUMN		
CFC12.CONCENTRATION	CFC12=CF2Cl2	
CH2O.COLUMN		
CH2O.CONCENTRATION		
CH3.COLUMN CH3.CONCENTRATION		
CH3Br.COLUMN		
CH3Br.CONCENTRATION		
CH4.COLUMN		
CH4.COLUMN.AMF	air-mass factor	
CH4.CONCENTRATION	Methane	
CH4.CONCENTRATION.AMF CH4.CONCENTRATION.AVK	air mass factor averaging kernel	
CH4.CONCENTRATION.AVK	averaying nerrier	
CHL.1.INDEX	Algal pigment index valid in Case 1 waters	
CHL.2.CONCENTRATION		
CHL.2.INDEX	Algal pigment index valid in Case 2 waters	
CHL.A.CONCENTRATION	Chlorophyll	Specified in Cal/Val. Also needed for DAISEX.
	Chlorophyll	Specified in Cal/Val. Also needed for DAISEX.
CHL.B.CONCENTRATION CHL.B.INDEX	Chlorophyll Chlorophyll	Specified in DAISEX data files. Specified in DAISEX data files.
CHL.B.INDEX CHL.TOTAL.CONCENTRATION	Chlorophyli	Specified in DAISEX data files.
CHL.TOTAL.INDEX	Chlorophyll	Specified in DAISEX data files.
CHL.FLUORESCENCE	Chlorophyll-Fluorescence	
CI.COLUMN		
CI.CONCENTRATION	Chlorine	
CI2.CONCENTRATION		ļ

CICOLUMN CIO.CONCENTRATION CIO.CONCENTRATION CIO.CONCENTRATION CIO.CONCENTRATION CIONC.CONCENTRATION CICUDD.COVER CICUDD.COVER CICUDD.COVER CICUDD.COVER CICUDD.COVER CICUDD.COVER CICUDD.COVER CICUDD.COVER CICUDD.COVER CICUDL.COVER CICUDL.COVER CICUDD.COVER CICUDL.COVER CICULLARE CICUDL.COVER CICUDL.COVER CICULLARE CICUDL.COVER CICULLARE CICULLARE CICUDL.COVER CICULLARE CI	DATA_VARIABLES	Comment	Debate
CICOCONCENTRATION CICO.CONCENTRATION CICO.CONCENTRA	(Variable Name) CI2O2.COLUMN		
CIO.CONCENTRATION         (Do not confuse the small 1 with a capital global could with a global could be global could	CI2O2.CONCENTRATION		
LOUDDROHENTRATION         ()           CIONG COLUMN         CIONG COLUMN           CIONG COLUMN HEIGHT         Cloud Base Pressure           CLOUD BOTTOM PRESSURE         Cloud Cover           CLOUD DOPOPLET NUMBER.CO         Cloud droplet effective radius (ref)           RADUD AVER HEIGHT         Cloud Top Height           CLOUD DAPER SURE         Cloud Top Presure           CLOUD DAPER SURE         Cloud Top Presure           CLOUD TOP HEIGHT         Cloud Top Presure           CLOUD TOP HEIGHT         Cloud Top Presure           CLOUD TOP HEISSURE         Cloud Top Presure           CLOUD TOP HEISSURE         Cloud Top Presure           CLOUD TOP HEISSURE         Cloud Top Presure           CLOUD TYPE         WMO codes           CR COLUMN         Arerass factor           CO COLUMN AFF         Airmass factor           CO COLUMN AGR         Cabur index f550/350 after molecular     <	CIO.COLUMN		
CIOND.CONCENTRATION CIOND2.COLUMN CIONCENTRATION COLOUCINTRATION COLOUCINTRATION COLOUCINTRATION COLUMN	CIO.CONCENTRATION		
CION22 COLUNN         Image: Column and the construction of the column and the	CIONO.COLUMN		
CIONC2 CONCENTRATION       Cloud Boatom Height         CIOO COLUMN       Cloud Boatom Height         CLOUD BOTTOM/PEGSURE       Cloud Boatom Height         CLOUD DOTTOM/PEGSURE       Cloud Cover         CLOUD COVER       Cloud droplet number concentration         CLOUD DOTTON       Text entries only         CLOUD DOPTICAL THICKNESS       Cloud droplet number concentration         CLOUD DAPTE TEFFECTIVE       Cloud droplet number concentration         CLOUD LAYER HEIGHT       Cloud Optical Thickness         CLOUD DOPTICAL THICKNESS       Cloud Top Pressure         CLOUD DOPTICAL THICKNESS       Cloud Top Pressure         CLOUD DOP PRESSURE       Cloud Top Pressure         CLOUD DOP PRESSURE       Cloud Top Pressure         CLOUD TOP PRESSURE       Cloud Top Pressure         CLOUD TOP RESSURE       Cloud Top Instance         COCOLUMN AMF       air-mass factor         COC.COUNN AMF       air-mass factor         COC.COUNN AMF       air-mass factor         COC.COUNN AMF       colour index f5507350 after molecular         COCOUNCENTRATION       Carbon monoxide         COCOUNCENTRATION       Carbon dioxide         COCOUNCENTRATION       Carbon dioxide         COCOUNCENTRATION       Carbon dioxide	CIONO.CONCENTRATION		
CIOD COLUMN     Cloud Bottom Height       CLOUD BOTTOM HEIGHT     Cloud Base Pressure       CLOUD BOTTOM PRESSURE     Cloud Base Pressure       CLOUD CONDITION     Text entries only       CLOUD CONDITION     Text entries only       CLOUD CONDERF     Cloud droplet effective radius (ref)       CLOUD DROPLET ENTRECTIVE     Cloud droplet effective radius (ref)       CLOUD LAYER HEIGHT     Cloud Otoplet file       CLOUD LAYER THICKNESS     Cloud Top Height       CLOUD LAYER THEIGHT     Cloud Top Height       CLOUD LAYER TRANSMISSION     Cloud Top Height       CLOUD TOP HEIGHT     Cloud Top Height       CL			
CIOD CONCENTRATION         Cloud Base Pressure           CLOUDE DOTTOM PRESSURE         Cloud Base Pressure           CLOUD CONTRINE         Cloud Cover           CLOUD COVER         Cloud coplet enters only           CLOUD COVER         Cloud droplet number concentration           CLOUD COVER         Cloud droplet number concentration           CLOUD DROPLET FUNKBER.CO         Cloud droplet number concentration           CLOUD LAYER HEIGHT         Cloud Optical Thickness           CLOUD LAYER THICKNESS         Cloud Top Pressure           CLOUD LAYER THICKNESS         Cloud Top Pressure           CLOUD TOP HEIGHT         Cloud Top Pressure           CLOUD TOP HEIGHT         Cloud Top Pressure           CLOUD TYPE         WMO codes           CN COLUMM         air-mass factor           CO.COLUMN AMF         air mass factor           CO.COLUMN CONCENTRATION         Carbon monoxide           CO.COLUMN CONCENTRATION         Carbon divide           CO2.CONCENTRATION         Carbon divide           CO2.CONCENTRATION         Carbon divide           CO2.CONCENTRATION         Carbon divide <td></td> <td></td> <td></td>			
CLOUD BOTTOM HEIGHT         Cloud Base Pressure           CLOUD BOTTOM PRESSURE         Cloud Cover           CLOUD CONDITION         Text entries only           CLOUD CONDITION         Cloud droplet effective radius (ref)           RADIUS         Cloud droplet effective radius (ref)           CLOUD DROPLET EFFECTIVE         Cloud droplet number concentration           NCENTRATION         Cloud droplet number concentration           CLOUD LAYER HEIGHT         Cloud Top Height           CLOUD LAYER TRANSMISSION         Cloud Top Height           CLOUD LAYER TRANSMISSION         Cloud Top Pressure           CLOUD TOP HEIGHT         Cloud Top Pressure           CLOUD TOP RESSURE         Cloud Top Pressure           CLOUD TYPE RESSURE         Cloud Top Pressure           CLOUD TYPE RESSURE         Cloud Top Pressure           CLOUD TYPE RESSURE         Cloud Top Height           CLOUD TYPE RESSURE         Cloud Top Height           CLOUD TYPE Cloud Top Height         Cloud Top Height           CLOUD TYPE         WINC codes           CACOLUMN         atveraging kernel           COCOLUMNAME         atveraging kernel           COCOLORTRATION         Carbon dioxide           COCOLORTRATION         Calour index f550/r350 after molecular			
CLOUD BOTTOM PRESSURE         Cloud Base Pressure           CLOUD CONDITION         Text entries only           CLOUD COVER         Cloud droplet effective radius (ref)           CLOUD DROPLET EFFECTIVE         Cloud droplet effective radius (ref)           CLOUD DROPLET NUMBER.CO         Cloud droplet effective radius (ref)           CLOUD LAYER HEIGHT         Cloud Optical Thickness           CLOUD LAYER THICKNESS         Cloud Top Height           CLOUD LAYER TRANSMISSION         CLOUD LAYER TRANSMISSION           CLOUD LAYER TRANSMISSION         CLOUD COVERS           CLOUD LAYER TRANSMISSION         CLOUD COVERS           CLOUD LOP RESSURE         Cloud Top Pressure           CLOUD NAME         air-mass factor           COCOCUMNN         air mass factor           COCOCOCENTRATION AMF         air mass factor           COCOCOCENTRATION AMF         air mass factor           COLOUR INDEX         Colour index f550/7350 after molecular absorption correction           COLOUR INDEX         Colour index f550/7350 after molecular absorption correction           COLOUR RATIO         Colour index f550/7350 after molecular absorption corre		Cloud Pottom Hoight	
CLOUD CONDITION         Text entries only           CLOUD DROPLET EFFECTIVE RADIUS         Cloud droplet effective radius (ref)           CLOUD DROPLET NUMBER.CO NCENTRATION         Cloud droplet effective radius (ref)           CLOUD LAYER HEIGHT         Cloud droplet number concentration           CLOUD LAYER HEIGHT         Cloud Top Height           CLOUD LAYER HEIGHT         Cloud Top Height           CLOUD LAYER HEIGHT         Cloud Top Height           CLOUD TOP PRESSURE         Cloud Top Height           CLOUD TOP PRESSURE         Cloud Top Pressure           CLOUD TOP PRESSURE         Cloud Top Pressure           CLOUD TOP PRESSURE         Cloud Top Pressure           CLOUD TOP PRESSURE         Cloud Top Transs factor           CO COLUMN AMF         air-mass factor           CO CONCENTRATION         Carbon monoxide           CO CONCENTRATION AVK         averaging kernel           CO2 COLUMN         Colour index f550/7350 after molecular           COLOUR, INDEX         Absorption correction           COLOUR, INDEX         Absorption correction           COLOUR, INDEX         Kg seeds/ha         Specified in DAISEX vegetation data files.           CROP SEED DENSITY, MASS         Kg seeds/ha         Specified in DAISEX vegetation data files.           CROP SEED DENSITY, MASS			
CLOUD COVER         Cloud Cover           CLOUD DROPLET KFECTIVE.         Cloud droplet effective radius (ref)           CLOUD DROPLET KUMBER.CO.         Cloud droplet effective radius (ref)           NCENTRATION         Cloud Data           CLOUD LAYER. HEIGHT         Cloud Optical Thickness           CLOUD LAYER.TRANSMISSION         Cloud Top Height           CLOUD LAYER.TRANSMISSION         Cloud Top Height           CLOUD TOP.HEIGHT         Cloud Top Height           CLOUD TOP RESSURE         Cloud Top Fressure           CLOUD TOP.RESSURE         Cloud Top Fressure           CLOUD TYPE         WMO codes           CO.COLUMN         air-mass factor           CO.COLUMN         air-mass factor           CO.CONCENTRATION         Carbon monxide           CO.CONCENTRATION         Carbon dioxide           CODE/2.COLUMN         air-mass factor           COLOURINDEX         Colour index f550/7350 after molecular absorption correction           COLOURINDEX         Colour index f550/7350 after molecular absorption correction           COLUURINDEX         Colour index f550/7350 after molecular absorption correction           COLOURINDEX         Colour index f550/7350 after molecular absorption correction           COLOURINDEX         Colour index f550/7350 after molecular absorption correction		h	
RADIUS       Cloud anopte effective radius (ref)         CLOUD DROPLET NUMBER.CO       Cloud droplet number concentration         NCENTRATION       Cloud droplet number concentration         CLOUD LAYER.THEIGHT       Cloud Optical Thickness         CLOUD LAYER.TRANSMISSION       Cloud Top Height         CLOUD LOP-HEIGHT       Cloud Top Height         CLOUD.TOP.HEIGHT       Cloud Top Height         CLOUD.TOP.HEIGHT       Cloud Top Height         CLOUD.TOP.RESSURE       Cloud Top Hersure         CLOUD.TYPE       WMQ codes         CNCOLUMN       air-mass factor         CO.CONCENTRATION       Carbon monoxide         CO.CONCENTRATION       Carbon monoxide         CO.CONCENTRATION       Carbon dioxide         CO2 CONCENTRATION       Carbon dioxide         CO2 CONCENTRATION       Carbon dioxide         CO2/COLUMN       Colour index f550/730 after molecular absorption correction         COLOUR INDEX       Colour index f550/730 after molecular absorption correction         COLUURTINE       Kag seeds/ha       Specified in DAISEX vegetation data files.         CROP.PLANT SPACING       Row spacing in meters       Specified in DAISEX vegetation data files.         CROP.PLANT SPACING       Row spacing in meters       Specified in DAISEX vegetation data files. <td>CLOUD.COVER</td> <td>, ,</td> <td></td>	CLOUD.COVER	, ,	
ANDUS	CLOUD.DROPLET.EFFECTIVE.	Cloud droplet effective radius (ref)	
NCENTRATION         Colud anglet humber concentration           CLOUD LAYER.THICKNESS         Cloud Optical Thickness           CLOUD.TOP.HEIGHT         Cloud Top Height           CLOUD.TOP.RESSURE         Cloud Top Height           CLOUD.TOP.RESSURE         Cloud Top Tressure           CLOUD.TOP.RESSURE         Cloud Top Tressure           CLOUD.TYPE         WM0 codes           CNCOLUMN         Chood monoxide           CO.CONCENTRATION         Carbon dioxide           CO2 COLUMN         Colour index f550/1350 after molecular           COLOUR INDEX         Colour index f550/1350 after molecular           COLOUR RATIO         Specified in DAISEX vegetation data files.           CROP SEED DENSITY PLANTS         Number of seedsha         Specified in DAISEX vegetation data files.           CROP PLANT.DENSITY         Senorfied in DAISEX vegetation data files.         Specif	RADIUS CLOUD.DROPLET.NUMBER.CO		
CLOUDLAYER,THICKNESS       Cloud Optical Thickness         CLOUDLAYER,TRANSMISSION       Cloud Top Height         CLOUD.TOP,HEIGHT       Cloud Top Height         CLOUD.TOP,RESSURE       Cloud Top Pressure         CLOUD.TYPE       WM0 codes         CNCCUJUMN       MM0 codes         CNCOLUMN       Choor Top Pressure         COLOLORN       Choor Construction         CO.COLUMN       Choor Construction         CO.COLUMN       Choor Construction         CO.COLUMN       Construction         CO.CONCENTRATION       Carbon moxide         CO.CONCENTRATION       Carbon moxide         CO.CONCENTRATION       Carbon dioxide         CO2 COLUMN       Colour index f550/7350 after molecular         COLOUR,INDEX       Colour index f550/7350 after molecular         COLOUR,INDEX       Colour index f550/7350 after molecular         COLOUR,INDEX       Specified in DAISEX vegetation data files.         CROP SEED DENSITY PLANTS       Kg seeds/ha       Specified in DAISEX vegetation data files.         CROP SEED DENSITY PLANTS       Kg seeds/ha       Specified in DAISEX vegetation data files.         CROP PLANT DENSITY       SENZFLEX       SenZerLEX         CROP PLANT DENSITY       Specified in DAISEX vegetation data files.	NCENTRATION	Cloud droplet number concentration	
CLOUD LAYER, TRANSMISSION       Cloud Optical Thickness         CLOUD.TOP, HEIGHT       Cloud Top Height         CLOUD.TOP, RESSURE       Cloud Top Pressure         CLOUD.TOP, RESSURE       Cloud Top Pressure         CLOUD.TOP, RESSURE       Cloud Top Pressure         CLOUD.TYPE       WM0 codes         CN.CONCENTRATION       Conconcentre         CO.COLUMN AMF       air-mass factor         CO.CONCENTRATION       Carbon monoxide         CO.CONCENTRATIONAWK       averaging kernel         CO.CONCENTRATION       Carbon dioxide         CO2.CONCENTRATION       Carbon dioxide         CO2.CONCENTRATION       Carbon dioxide         CO2.CONCENTRATION       Carbon dioxide         CO2.CONCENTRATION       Carbon dioxide         COLOUR, INDEX       Colour index f550/350 after molecular absorption correction         COLOUR, RATIO       Colour index f550/350 after molecular absorption correction         COLOUR, INDEX       Colour index f550/350 after molecular absorption correction         COLOUR, INDEX       Colour index f550/350 after molecular absorption correction         COLOUR, RATIO       Colour index f550/350 after molecular absorption correction         COLOUR, RATIO       Specified in DAISEX vegetation data files.         CROP, PLANT, DENSITY       Number of			
CLOUD OPTICAL THICKNESS       Cloud Optical Thickness         CLOUD TOP.PRESSURE       Cloud Top Pressure         CLOUD TOP.PRESSURE       Cloud Top Pressure         CLOUD.TOP.PRESSURE       Cloud Top Pressure         CLOUD TOP.PRESSURE       Cloud Top Pressure         CLOUD.TYPE       WMO codes         CNCOLUMN       Choconcentration         CO.COLUMN AMF       air-mass factor         CO.CONCENTRATION       Carbon monoxide         CO.CONCENTRATION AVF       averaging kernel         CO2.COLUMN       Coloconcentration         CO.CONCENTRATION       Carbon monoxide         CO2.COLUMN       Colour index f550/7350 after molecular absorption correction         COLOUR INDEX       Colour index f550/7350 after molecular absorption correction         COLOUR RATIO       Colour index f550/7350 after molecular absorption correction         COLOUR RATIO       Specified in DAISEX vegetation data files.         CROP SEED DENSITY PLANTS       Number of seeds/ha       Specified in DAISEX vegetation data files.         CROP SEED DENSITY PLANTS       Number of seeds/ha       Specified in DAISEX vegetation data files.         CROP PLANT DENSITY       SPAPLEX       Specified in DAISEX vegetation data files.         CROP.PLANT DENSITY       Specified in DAISEX vegetation data files.       Specified in DAIS			
CLOUD.TOP.HEIGHT       Cloud Top Height         CLOUD.TOP.PRESSURE       Cloud Top Pressure         CLOUD.TYPE       WMO codes         CN.CONCENTRATION			
CLOUD.TYPE       WMO codes         CN.CONCENTRATION	CLOUD.TOP.HEIGHT		
CN.COLUMN       CN.CONCENTRATION         CN.CONCENTRATION       air-mass factor         CO.COLUMN AMF       air-mass factor         CO.CONCENTRATION AMF       air mass factor         CO.CONCENTRATION AMF       air mass factor         CO.CONCENTRATION AWF       air mass factor         CO.CONCENTRATION AWF       air mass factor         CO.CONCENTRATION       Carbon dioxide         CO2.COLUMN       Colour index f550/f350 after molecular absorption correction         COLOUR.INDEX       Colour index f550/f350 after molecular absorption correction         COLOUR.RATIO       Specified in DAISEX vegetation data files.         CROP SEED DENSITY.PLANTS       Number of seeds/ha       Specified in DAISEX vegetation data files.         CROP SEED DENSITY.PLANTS       Number of seeds/ha       Specified in DAISEX vegetation data files.         CROP PLANT.DENSITY       SENZFLEX       Specified in DAISEX vegetation data files.         CROP.PLANT.DENSITY       SENZFLEX       Specified in DAISEX vegetation data files.         CROP.LEAVES.WEIGHT       Plant height in meters       Specified in DAISEX vegetation data files.         CROP.LEAVES.MCISTURE       Water content of leaves in weight %       Specified in DAISEX vegetation data files.         CROP.LEAVES.MCISTURE       Water content of teaves weith mode FRESH or DRY)       Specified in DAISEX	CLOUD.TOP.PRESSURE	Cloud Top Pressure	
CN.CONCENTRATION       CO.COLUMN.AMF         CO.COLUMN.AMF       air-mass factor         CO.CONCENTRATION.AMF       air mass factor         CO.CONCENTRATION.AMF       air mass factor         CO.CONCENTRATION.AMF       air mass factor         CO.CONCENTRATION.AMF       air mass factor         CO.CONCENTRATION.AWK       averaging kernel         CO2.CONCENTRATION       Carbon dioxide         CO2.CONCENTRATION       Carbon dioxide         COLOUR.INDEX       Colour index f550/1350 after molecular absorption correction         COLOUR.INDEX       Colour index f550/1350 after molecular absorption correction         COLOUR.RATIO       Colour index f550/1350 after molecular absorption correction         CONDUCTIVITY       Colour index f550/1350 after molecular absorption correction         CONDUCTIVITY       Colour index f550/1350 after molecular absorption correction         CROP.ROW.SPACING       Row spacing in meters       Specified in DAISEX vegetation data files.         CROP.PLANT.DENSITY       SentreFLEX       Specified in DAISEX vegetatin data files.	CLOUD.TYPE	WMO codes	
CO. COLUMN       air-mass factor         CO. CONCENTRATION       Carbon monoxide         CO. CONCENTRATION.AMF       air mass factor         CO. CONCENTRATION.AMF       air mass factor         CO. CONCENTRATION.AMF       air mass factor         CO. CONCENTRATION.AWF       air mass factor         CO. CONCENTRATION       Carbon dioxide         CO2. CONCENTRATION       Carbon dioxide         COPE.COLUMN       Colour index f550/f350 after molecular absorption correction         COLOUR.RATIO       Colour index f550/f350 after molecular absorption correction         COLOUR.RATIO       Colours index f550/f350 after molecular absorption correction         CODOUR.RATIO       Colours index f550/f350 after molecular absorption correction         CONDUCTIVITY       CROP.SEED.DENSITY.MASS         Kg seeds/ha       Specified in DAISEX vegetation data files.         CROP.ROW.DIRECTION       SENZFLEX         CROP.ROW.DIRECTION       SENZFLEX         CROP.PLANT.SPACING       plant spacing in meters       Specified in DAISEX vegetation data files.         CROP.PLANT.SPACING       plant spacing in meters       Specified in DAISEX vegetation data files.         CROP.PLANT.SPACING       plant spacing in meters       Specified in DAISEX vegetation data files.         CROP.PLANT.SPACING       plant weight in grammes			
CO.COLUMN.AMF         air-mass factor           CO.CONCENTRATION         Carbon monoxide           CO.CONCENTRATION.AMF         air mass factor           CO.CONCENTRATION.AMF         air mass factor           CO.CONCENTRATION.AWK         averaging kernel           CO2.COLUMN         CO2.COLUMN           CO2.COLUMN         Colour index f550/350 after molecular absorption correction           COLOUR.INDEX         Colour index f550/350 after molecular absorption correction           COLOUR.RATIO         Colour index f550/350 after molecular absorption correction           COLOUR.RATIO         Colour index f550/350 after molecular absorption correction           CONDUCTIVITY         Colour index f550/350 after molecular absorption correction           CONDUCTIVITY         Specified in DAISEX vegetation data files.           CROP.SEED.DENSITY.PLANTS         Number of seeds/ha         Specified in DAISEX vegetation data files.           CROP.ROW.DIRECTION         SENZFLEX         SCROP.CANOPY.STRUCTURE         SENZFLEX           CROP.PLANT.DENSITY         SENZFLEX         SPECIFIEd in DAISEX vegetation data files.           CROP.PLANT.NEGHT         Plant height in meters         Specified in DAISEX vegetation data files.           CROP.PLANT.HEIGHT         Plant height in grammes of leaves (use with mode FRESH or DRY)         Specified in DAISEX vegetation data files.			
CO.CONCENTRATION       Carbon monoxide         CO.CONCENTRATION.AVF       air mass factor         CO.CONCENTRATION.AVK       averaging kernel         CO2.CONCENTRATION       Carbon dioxide         CO2.CONCENTRATION       Carbon dioxide         CO2.CONCENTRATION       Carbon dioxide         CO2.CONCENTRATION       Carbon dioxide         CO2.CONCENTRATION       Colour index f550/f350 after molecular         COLOUR.INDEX       Colour index f550/f350 after molecular         COLOUR.RATIO       Colour index f550/f350 after molecular         COLOUR.RATIO       Colour index f550/f350 after molecular         CONDUCTIVITY       Kg seeds/ha         Specified in DAISEX vegetation data files.         CROP.SEED.DENSITY.PLANTS       Number of seeds/ha         CROP.ROW.SPACING       Row spacing in meters         CROP.ROW.DIRECTION       SENZFLEX         CROP.PLANT.DENSITY       SENZFLEX         CROP.PLANT.SPACING       plant spacing in meters       Specified in DAISEX vegetation data files.         CROP.PLANT.HEIGHT       Plant height in grammes of leaves (use with mode FRESH or DRY)       Specified in DAISEX vegetation data files.         CROP.LEAVES.MOISTURE       Water content of leaves in weight %       Specified in DAISEX vegetation data files.         CROP.STEM.MOISTURE       W		dia mangana faratan	
CO.CONCENTRATION.AMF       air mass factor         CO.CONCENTRATION.AVK       averaging kernel         CO2.COLUMN       Carbon dioxide         CO2.COLUMN       Carbon dioxide         CO2.COLUMN       Carbon dioxide         CO2.COLUMN       Colour index f550/f350 after molecular absorption correction         COLOUR.INDEX       Colour index f550/f350 after molecular absorption correction         COLOUR.RATIO       Colour index f550/f350 after molecular absorption correction         COLOUR.RATIO       COLOUR.RATIO         COP.SEED.DENSITY.MASS       Kg seeds/ha         Specified in DAISEX vegetation data files.         CROP.SEED.DENSITY.PLANTS       Number of seeds/ha         Specified in DAISEX vegetation data files.         CROP.ROW.SPACING       Row spacing in meters         Specified in DAISEX vegetation data files.         CROP.PLANT.DENSITY       SEN2FLEX         CROP.PLANT.SPACING       plant spacing in meters       Specified in DAISEX vegetation data files.         CROP.PLANT.SPACING       plant spacing in meters       Specified in DAISEX vegetation data files.         CROP.LEAVES.MUSTURE       Water content of leaves (use with mode FRESH or DRY)       Specified in DAISEX vegetation data files.         CROP.LEAVES.DRYMATTER       Dry matter content of leaves in %       Specified in DAISEX vegetation data f			
CO.CONCENTRATION.AVK       averaging kernel         CO2.CONCENTRATION       Carbon dioxide         CO2.CONCENTRATION       Carbon dioxide         COF2.COLUMN       Colour index f550/1350 after molecular absorption correction         COLOUR.INDEX       Colour index f550/1350 after molecular absorption correction         COLOUR.RATIO       Colour index f550/1350 after molecular absorption correction         CONDUCTIVITY       CROP.SEED.DENSITY.PLANTS         CROP.SEED.DENSITY.PLANTS       Number of seeds/ha         Specified in DAISEX vegetation data files.         CROP.ROW.SPACING       Row spacing in meters         CROP.ROW.DIRECTION       SEN2FLEX         CROP.PLANT.DENSITY       StenzerLEX         CROP.PLANT.DENSITY       Specified in DAISEX vegetation data files.         CROP.PLANT.BENGTY       SenzerLEX         CROP.PLANT.BENGTY       Specified in DAISEX vegetation data files.         CROP.PLANT.BENGTY       Specified in DAISEX vegetation data files.         CROP.PLANT.BENGTY       Veight in grammes of leaves (use with mode FRESH or DRY)         CROP.LEAVES.MOISTURE       Water content of leaves in weight %       Specified in DAISEX vegetation data files.         CROP.LEAVES.DORYMATTER       Dry matter content of leaves in weight %       Specified in DAISEX vegetation data files.         CROP.STEM.MOISTURE			
CO2.COLUMN       Carbon dioxide         CO2.CONCENTRATION       Carbon dioxide         CO2.CONCENTRATION       Colour index f550/f350 after molecular absorption correction         COLOUR.INDEX       Colour index f550/f350 after molecular absorption correction         COLOUR.RATIO       COLOUR.RATIO         CONDUCTIVITY       COLOUR.SEED.DENSITY.MASS         KGP.SEED.DENSITY.PLANTS       Number of seeds/ha         Specified in DAISEX vegetation data files.         CROP.SEED.DENSITY.PLANTS       Number of seeds/ha         Specified in DAISEX vegetation data files.         CROP.ROW.DIRECTION       SEN2FLEX         CROP.ROW.DIRECTION       SEN2FLEX         CROP.PLANT.DENSITY       Sencified in DAISEX vegetation data files.         CROP.PLANT.DENSITY       Sencified in DAISEX vegetation data files.         CROP.PLANT.BEGHT       Plant height in meters       Specified in DAISEX vegetation data files.         CROP.LEAVES.WEIGHT       Weight in grammes of leaves in weight %       Specified in DAISEX vegetation data files.         CROP.LEAVES.MOISTURE       Water content of leaves in weight %       Specified in DAISEX vegetation data files.         CROP.STEM.MOISTURE       Water content of leaves in %       Specified in DAISEX vegetation data files.         CROP.STEM.MOISTURE       Water content of leaves in %       Specified in DAISEX			
CO2.CONCENTRATION         Carbon dioxide           COF2.COLUMN         Colour index f550/f350 after molecular absorption correction           COLOUR.INDEX         Colour index f550/f350 after molecular absorption correction           COLOUR.RATIO         Colour RATIO           CONDUCTIVITY         CROP.SEED.DENSITY.PLANTS           CROP.SEED.DENSITY.PLANTS         Kg seeds/ha           Specified in DAISEX vegetation data files.           CROP.ROW.SPACING         Row spacing in meters           CROP.ROW.DIRECTION         SEN2FLEX           CROP.PLANT.DENSITY         SEN2FLEX           CROP.PLANT.DENSITY         SenzerLEX           CROP.PLANT.BEGHT         Plant height in meters           Specified in DAISEX vegetation data files.         Specified in DAISEX vegetation data files.           CROP.PLANT.BENGIT         Plant height in meters         Specified in DAISEX vegetation data files.           CROP.PLANT.BEGHT         Weight in grammes of leaves (use with mode FRESH or DRY)         Specified in DAISEX vegetation data files.           CROP.STEM.WEIGHT         Dry matter content of leaves in %         Specified in DAISEX vegetation data files.           CROP.STEM.MOISTURE         Water content of stem in weight %         Specified in DAISEX vegetation data files.           CROP.STEM.MOISTURE         Water content of stem in %         Specified in DAISEX vegeta			
COF2.COLUMN         Colour index f550/f350 after molecular absorption correction           COLOUR.INDEX         Colour index f550/f350 after molecular absorption correction           COLOUR.RATIO         Colour index f550/f350 after molecular absorption correction           CONDUCTIVITY         CROP.SEED.DENSITY.MASS           CROP.SEED.DENSITY.PLANTS         Number of seeds/ha         Specified in DAISEX vegetation data files.           CROP.ROW.SPACING         Row spacing in meters         Specified in DAISEX vegetation data files.           CROP.ROW.DIRECTION         SEN2FLEX         CROP.CROM.OV.STRUCTURE           CROP.ROM.OPY.STRUCTURE         Plant height in meters         Specified in DAISEX vegetation data files.           CROP.PLANT.PACING         plant spacing in meters         Specified in DAISEX vegetation data files.           CROP.LEAVES.WEIGHT         Plant height in meters         Specified in DAISEX vegetation data files.           CROP.LEAVES.MOISTURE         Water content of leaves in weight %         Specified in DAISEX vegetation data files.           CROP.STEM.WEIGHT         Weight in grammes of stem (use with mode FRESH or DRY)         Specified in DAISEX vegetation data files.           CROP.STEM.MOISTURE         Water content of stem in weight %         Specified in DAISEX vegetation data files.           CROP.STEM.MOISTURE         Water content of stem in weight %         Specified in DAISEX vegetation data files.		Carbon dioxide	
COLOUR.INDEX         Colour index f550/f350 after molecular absorption correction           COLOUR.RATIO			
COLOUR.INDEX         absorption correction           COLOUR.RATIO	COF2.CONCENTRATION		
CONDUCTIVITY         Kg seeds/ha         Specified in DAISEX vegetation data files.           CROP.SEED.DENSITY.PLANTS         Number of seeds/ha         Specified in DAISEX vegetation data files.           CROP.SEED.DENSITY.PLANTS         Number of seeds/ha         Specified in DAISEX vegetation data files.           CROP.ROW.SPACING         Row spacing in meters         Specified in DAISEX vegetation data files.           CROP.ROW.DIRECTION         SEN2FLEX           CROP.PLANT.DENSITY         SEN2FLEX           CROP.PLANT.SPACING         plant spacing in meters         Specified in DAISEX vegetation data files.           CROP.PLANT.SPACING         plant spacing in meters         Specified in DAISEX vegetation data files.           CROP.PLANT.SPACING         plant height in meters         Specified in DAISEX vegetation data files.           CROP.LEAVES.WEIGHT         Weight in grammes of leaves (use with mode FRESH or DRY)         Specified in DAISEX vegetation data files.           CROP.STEM.WEIGHT         Water content of leaves in weight %         Specified in DAISEX vegetation data files.           CROP.STEM.MOISTURE         Water content of stem in weight %         Specified in DAISEX vegetation data files.           CROP.STEM.MOISTURE         Dry matter content of stem in weight %         Specified in DAISEX vegetation data files.           CROP.STEM.MOISTURE         Dry matter content of stem in %         Specified in	COLOUR.INDEX		
CROP.SEED.DENSITY.MASS         Kg seeds/ha         Specified in DAISEX vegetation data files.           CROP.SEED.DENSITY.PLANTS         Number of seeds/ha         Specified in DAISEX vegetation data files.           CROP.ROW.SPACING         Row spacing in meters         Specified in DAISEX vegetation data files.           CROP.ROW.DIRECTION         SEN2FLEX           CROP.CANOPY.STRUCTURE         SEN2FLEX           CROP.LANT.DENSITY         SEN2FLEX           CROP.LANT.SPACING         plant spacing in meters         Specified in DAISEX vegetation data files.           CROP.PLANT.BENSITY         SEN2FLEX           CROP.PLANT.DENSITY         SEN2FLEX           CROP.PLANT.BENSITY         Specified in DAISEX vegetation data files.           CROP.PLANT.BENSITY         Specified in DAISEX vegetation data files.           CROP.PLANT.HEIGHT         Plant height in meters         Specified in DAISEX vegetation data files.           CROP.LEAVES.WEIGHT         Weight in grammes of leaves (use with mode FRESH or DRY)         Specified in DAISEX vegetation data files.           CROP.STEM.WEIGHT         Weight in grammes of stem (use with mode FRESH or DRY)         Specified in DAISEX vegetation data files.           CROP.STEM.MOISTURE         Water content of stem in weight %         Specified in DAISEX vegetation data files.           CROP.TOTAL.WEIGHT         Weight in grammes of total plant (use with mo	COLOUR.RATIO		
CROP.SEED.DENSITY.PLANTS         Number of seeds/ha         Specified in DAISEX vegetation data files.           CROP.ROW.SPACING         Row spacing in meters         Specified in DAISEX vegetation data files.           CROP.ROW.DIRECTION         SEN2FLEX           CROP.PLANT.DENSITY         SEN2FLEX           CROP.PLANT.DENSITY         SEN2FLEX           CROP.PLANT.SPACING         plant spacing in meters         Specified in DAISEX vegetation data files.           CROP.PLANT.SPACING         plant spacing in meters         Specified in DAISEX vegetation data files.           CROP.PLANT.SPACING         plant spacing in meters         Specified in DAISEX vegetation data files.           CROP.PLANT.HEIGHT         Plant height in meters         Specified in DAISEX vegetation data files.           CROP.LEAVES.WEIGHT         Weight in grammes of leaves (use with mode FRESH or DRY)         Specified in DAISEX vegetation data files.           CROP.STEM.WEIGHT         Weight in grammes of stem (use with mode FRESH or DRY)         Specified in DAISEX vegetation data files.           CROP.STEM.MOISTURE         Water content of stem in weight %         Specified in DAISEX vegetation data files.           CROP.STEM.MOISTURE         Water content of stem in weight %         Specified in DAISEX vegetation data files.           CROP.STEM.MOISTURE         Water content of stem in %         Specified in DAISEX vegetation data files.      <	CONDUCTIVITY		
CROP.ROW.SPACING         Row spacing in meters         Specified in DAISEX vegetation data files.           CROP.ROW.DIRECTION         SEN2FLEX           CROP.PLANT.DENSITY         SEN2FLEX           CROP.PLANT.SPACING         plant spacing in meters         Specified in DAISEX vegetation data files.           CROP.PLANT.SPACING         plant spacing in meters         Specified in DAISEX vegetation data files.           CROP.PLANT.HEIGHT         Plant height in meters         Specified in DAISEX vegetation data files.           CROP.LEAVES.WEIGHT         Weight in grammes of leaves (use with mode FRESH or DRY)         Specified in DAISEX vegetation data files.           CROP.LEAVES.MOISTURE         Water content of leaves in weight %         Specified in DAISEX vegetation data files.           CROP.STEM.WEIGHT         Weight in grammes of stem (use with mode FRESH or DRY)         Specified in DAISEX vegetation data files.           CROP.STEM.MOISTURE         Water content of stem in weight %         Specified in DAISEX vegetation data files.           CROP.STEM.MOISTURE         Water content of stem in weight %         Specified in DAISEX vegetation data files.           CROP.TOTAL.WEIGHT         Weight in grammes of total plant (use with mode FRESH or DRY)         Specified in DAISEX vegetation data files.           CROP.TOTAL.WEIGHT         Dry matter content of stem in weight %         Specified in DAISEX vegetation data files.           CROP		°	
CROP.ROW.DIRECTION       SEN2FLEX         CROP.PLANT.DENSITY       SEN2FLEX         CROP.PLANT.DENSITY       SEN2FLEX         CROP.CANOPY.STRUCTURE       SEN2FLEX         CROP.PLANT.SPACING       plant spacing in meters       Specified in DAISEX vegetation data files.         CROP.PLANT.HEIGHT       Plant height in meters       Specified in DAISEX vegetation data files.         CROP.LEAVES.WEIGHT       Weight in grammes of leaves (use with mode FRESH or DRY)       Specified in DAISEX vegetation data files.         CROP.LEAVES.MOISTURE       Water content of leaves in weight %       Specified in DAISEX vegetation data files.         CROP.LEAVES.MOISTURE       Water content of leaves in %       Specified in DAISEX vegetation data files.         CROP.STEM.WEIGHT       Weight in grammes of stem (use with mode FRESH or DRY)       Specified in DAISEX vegetation data files.         CROP.STEM.MOISTURE       Water content of stem in weight %       Specified in DAISEX vegetation data files.         CROP.STEM.MOISTURE       Dry matter content of stem in %       Specified in DAISEX vegetation data files.         CROP.TOTAL.WEIGHT       Weight in grammes of total plant (use with mode FRESH or DRY)       Specified in DAISEX vegetation data files.         CROP.TOTAL.WEIGHT       Weight in grammes of total plant in weight %       Specified in DAISEX vegetation data files.         CROP.TOTAL.WEIGHT       Weight in gramm			
CROP.PLANT.DENSITY         SEN2FLEX           CROP.CANOPY.STRUCTURE         SEN2FLEX           CROP.PLANT.SPACING         plant spacing in meters         Specified in DAISEX vegetation data files.           CROP.PLANT.HEIGHT         Plant height in meters         Specified in DAISEX vegetation data files.           CROP.LEAVES.WEIGHT         Weight in grammes of leaves (use with mode FRESH or DRY)         Specified in DAISEX vegetation data files.           CROP.LEAVES.MOISTURE         Water content of leaves in weight %         Specified in DAISEX vegetation data files.           CROP.LEAVES.MOISTURE         Water content of leaves in weight %         Specified in DAISEX vegetation data files.           CROP.LEAVES.MOISTURE         Water content of leaves in %         Specified in DAISEX vegetation data files.           CROP.STEM.WEIGHT         Weight in grammes of stem (use with mode FRESH or DRY)         Specified in DAISEX vegetation data files.           CROP.STEM.MOISTURE         Water content of stem in weight %         Specified in DAISEX vegetation data files.           CROP.TOTAL.WEIGHT         Weight in grammes of total plant (use with mode FRESH or DRY)         Specified in DAISEX vegetation data files.           CROP.TOTAL.MOISTURE         Water content of total plant in weight %         Specified in DAISEX vegetation data files.           CROP.TOTAL.DRYMATTER         Dry matter content of stem in %         Specified in DAISEX vegetation data files.		Row spacing in meters	
CROP.CANOPY.STRUCTURESEN2FLEXCROP.PLANT.SPACINGplant spacing in metersSpecified in DAISEX vegetation data files.CROP.PLANT.HEIGHTPlant height in metersSpecified in DAISEX vegetation data files.CROP.LEAVES.WEIGHTWeight in grammes of leaves (use with mode FRESH or DRY)Specified in DAISEX vegetation data files.CROP.LEAVES.MOISTUREWater content of leaves in weight %Specified in DAISEX vegetation data files.CROP.LEAVES.MOISTUREWater content of leaves in weight %Specified in DAISEX vegetation data files.CROP.LEAVES.DRYMATTERDry matter content of leaves in %Specified in DAISEX vegetation data files.CROP.STEM.WEIGHTWeight in grammes of stem (use with mode FRESH or DRY)Specified in DAISEX vegetation data files.CROP.STEM.MOISTUREWater content of stem in weight %Specified in DAISEX vegetation data files.CROP.STEM.MOISTUREWater content of stem in weight %Specified in DAISEX vegetation data files.CROP.TOTAL.WEIGHTWeight in grammes of total plant (use with mode FRESH or DRY)Specified in DAISEX vegetation data files.CROP.TOTAL.WEIGHTWeight in grammes of total plant in weight %Specified in DAISEX vegetation data files.CROP.TOTAL.MOISTUREDry matter content of total plant in %Specified in DAISEX vegetation data files.CROP.TOTAL.NOISTUREDry matter content of total plant in %Specified in DAISEX vegetation data files.CROP.TOTAL.DRYMATTERDry matter content of total plant in %Specified in DAISEX vegetation data files.CROP.TOTAL.DRYMATTERDry matter content of total plant in % </td <td></td> <td></td> <td></td>			
CROP.PLANT.SPACING         plant spacing in meters         Specified in DAISEX vegetation data files.           CROP.PLANT.HEIGHT         Plant height in meters         Specified in DAISEX vegetation data files.           CROP.LEAVES.WEIGHT         Weight in grammes of leaves (use with mode FRESH or DRY)         Specified in DAISEX vegetation data files.           CROP.LEAVES.MOISTURE         Water content of leaves in weight %         Specified in DAISEX vegetation data files.           CROP.LEAVES.DRYMATTER         Dry matter content of leaves in %         Specified in DAISEX vegetation data files.           CROP.STEM.WEIGHT         Weight in grammes of stem (use with mode FRESH or DRY)         Specified in DAISEX vegetation data files.           CROP.STEM.MOISTURE         Water content of stem in weight %         Specified in DAISEX vegetation data files.           CROP.STEM.MOISTURE         Water content of stem in weight %         Specified in DAISEX vegetation data files.           CROP.STEM.MOISTURE         Water content of stem in weight %         Specified in DAISEX vegetation data files.           CROP.TOTAL.WEIGHT         With mode FRESH or DRY)         Specified in DAISEX vegetation data files.           CROP.TOTAL.WEIGHT         Weight in grammes of total plant (use with mode FRESH or DRY)         Specified in DAISEX vegetation data files.           CROP.TOTAL.MOISTURE         Water content of total plant in weight %         Specified in DAISEX vegetation data files.			
CROP.PLANT.HEIGHT         Plant height in meters         Specified in DAISEX vegetation data files.           CROP.LEAVES.WEIGHT         Weight in grammes of leaves (use with mode FRESH or DRY)         Specified in DAISEX vegetation data files.           CROP.LEAVES.MOISTURE         Water content of leaves in weight %         Specified in DAISEX vegetation data files.           CROP.LEAVES.DRYMATTER         Dry matter content of leaves in weight %         Specified in DAISEX vegetation data files.           CROP.STEM.WEIGHT         Weight in grammes of stem (use with mode FRESH or DRY)         Specified in DAISEX vegetation data files.           CROP.STEM.MOISTURE         Water content of stem in weight %         Specified in DAISEX vegetation data files.           CROP.STEM.MOISTURE         Water content of stem in weight %         Specified in DAISEX vegetation data files.           CROP.STEM.MOISTURE         Water content of stem in weight %         Specified in DAISEX vegetation data files.           CROP.TOTAL.WEIGHT         Weight in grammes of total plant (use with mode FRESH or DRY)         Specified in DAISEX vegetation data files.           CROP.TOTAL.WEIGHT         Weight in grammes of total plant in weight %         Specified in DAISEX vegetation data files.           CROP.TOTAL.MOISTURE         Water content of total plant in weight %         Specified in DAISEX vegetation data files.           CROP.TOTAL.MOISTURE         Dry matter content of total plant in weight %         Specifie		plant spacing in meters	
CROP.LEAVES.WEIGHTTo mode FRESH or DRY)Specified in DAISEX vegetation data files.CROP.LEAVES.MOISTUREWater content of leaves in weight %Specified in DAISEX vegetation data files.CROP.LEAVES.DRYMATTERDry matter content of leaves in %Specified in DAISEX vegetation data files.CROP.STEM.WEIGHTWeight in grammes of stem (use with mode FRESH or DRY)Specified in DAISEX vegetation data files.CROP.STEM.MOISTUREWater content of stem in weight %Specified in DAISEX vegetation data files.CROP.STEM.DRYMATTERDry matter content of stem in weight %Specified in DAISEX vegetation data files.CROP.TOTAL.WEIGHTWater content of stem in weight %Specified in DAISEX vegetation data files.CROP.TOTAL.WEIGHTWeight in grammes of total plant (use with mode FRESH or DRY)Specified in DAISEX vegetation data files.CROP.TOTAL.MOISTUREWater content of total plant in weight %Specified in DAISEX vegetation data files.CROP.TOTAL.MOISTUREWater content of total plant in weight %Specified in DAISEX vegetation data files.CROP.TOTAL.DRYMATTERDry matter content of total plant in weight %Specified in DAISEX vegetation data files.CROP.TOTAL.MOISTUREWater content of total plant in weight %Specified in DAISEX vegetation data files.CROP.TOTAL.DRYMATTERDry matter content of total plant in %Specified in DAISEX vegetation data files.DATETIMEDay atter content of total plant in %Specified in DAISEX vegetation data files.DATETIMEDay 1 in JJ2000, meaning that Jan. 1, 2000 at 00:00 hrs = DATETIMEDay 1 is January 1st.at 24hrs.<	CROP.PLANT.HEIGHT		
CROP.LEAVES.MOISTUREWater content of leaves in weight %Specified in DAISEX vegetation data files.CROP.LEAVES.DRYMATTERDry matter content of leaves in %Specified in DAISEX vegetation data files.CROP.STEM.WEIGHTWeight in grammes of stem (use with mode FRESH or DRY)Specified in DAISEX vegetation data files.CROP.STEM.MOISTUREWater content of stem in weight %Specified in DAISEX vegetation data files.CROP.STEM.DRYMATTERDry matter content of stem in weight %Specified in DAISEX vegetation data files.CROP.STEM.DRYMATTERDry matter content of stem in %Specified in DAISEX vegetation data files.CROP.TOTAL.WEIGHTWeight in grammes of total plant (use with mode FRESH or DRY)Specified in DAISEX vegetation data files.CROP.TOTAL.MOISTUREWater content of total plant in weight %Specified in DAISEX vegetation data files.CROP.TOTAL.MOISTUREWater content of total plant in weight %Specified in DAISEX vegetation data files.CROP.TOTAL.DRYMATTERDry matter content of total plant in weight %Specified in DAISEX vegetation data files.CROP.TOTAL.DRYMATTERDry matter content of total plant in %Specified in DAISEX vegetation data files.DATETIMEDate content of total plant in weight %Specified in DAISEX vegetation data files.DATETIMEDate content of total plant in %Specified in DAISEX vegetation data files.DATETIMEData 1, 2000 at 00:00:00 hrs = DATETIME 0.000000DAISEX vegetation data files.DATETIMEDay 1 is January 1st.at 24hrs.Day 1 is January 1st.at 24hrs.DEPTHWater depthDA	CROP.LEAVES.WEIGHT		Specified in DAISEX vegetation data files.
CROP.LEAVES.DRYMATTER         Dry matter content of leaves in %         Specified in DAISEX vegetation data files.           CROP.STEM.WEIGHT         Weight in grammes of stem (use with mode FRESH or DRY)         Specified in DAISEX vegetation data files.           CROP.STEM.MOISTURE         Water content of stem in weight %         Specified in DAISEX vegetation data files.           CROP.STEM.DRYMATTER         Dry matter content of stem in weight %         Specified in DAISEX vegetation data files.           CROP.STEM.DRYMATTER         Dry matter content of stem in %         Specified in DAISEX vegetation data files.           CROP.TOTAL.WEIGHT         Weight in grammes of total plant (use with mode FRESH or DRY)         Specified in DAISEX vegetation data files.           CROP.TOTAL.WEIGHT         Weight in grammes of total plant in weight %         Specified in DAISEX vegetation data files.           CROP.TOTAL.MOISTURE         Water content of total plant in weight %         Specified in DAISEX vegetation data files.           CROP.TOTAL.DRYMATTER         Dry matter content of total plant in weight %         Specified in DAISEX vegetation data files.           CROP.TOTAL.DRYMATTER         Dry matter content of total plant in %         Specified in DAISEX vegetation data files.           CROP.TOTAL.DRYMATTER         Dry matter content of total plant in %         Specified in DAISEX vegetation data files.           DATETIME         Date 1 in January 1000 on meaning that January 1 m JJD2000, meaning tha	CROP.LEAVES.MOISTURE		Specified in DAISEX vegetation data files.
CROP.STEM.WEIGHTmode FRESH or DRY)Specified in DAISEX vegetation data files.CROP.STEM.MOISTUREWater content of stem in weight %Specified in DAISEX vegetation data files.CROP.STEM.DRYMATTERDry matter content of stem in %Specified in DAISEX vegetation data files.CROP.TOTAL.WEIGHTWeight in grammes of total plant (use with mode FRESH or DRY)Specified in DAISEX vegetation data files.CROP.TOTAL.MOISTUREWater content of total plant in weight %Specified in DAISEX vegetation data files.CROP.TOTAL.MOISTUREWater content of total plant in weight %Specified in DAISEX vegetation data files.CROP.TOTAL.DRYMATTERDry matter content of total plant in weight %Specified in DAISEX vegetation data files.CROP.TOTAL.DRYMATTERDry matter content of total plant in %Specified in DAISEX vegetation data files.DATETIMEDATETIMEDay and MJD2000, meaning that Jan. 1, 2000 at 00:00:00 hrs = DATETIME 0.000000DAY.MISSION.ELAPSEDDAY.OF.YEARDay 1 is January 1st.at 24hrs.Day 1 is January 1st.at 24hrs.DEPTHWater depthDEPTH.KD	CROP.LEAVES.DRYMATTER	5	
CROP.STEM.DRYMATTER         Dry matter content of stem in %         Specified in DAISEX vegetation data files.           CROP.TOTAL.WEIGHT         Weight in grammes of total plant (use with mode FRESH or DRY)         Specified in DAISEX vegetation data files.           CROP.TOTAL.WEIGHT         Weight in grammes of total plant (use with mode FRESH or DRY)         Specified in DAISEX vegetation data files.           CROP.TOTAL.MOISTURE         Water content of total plant in weight %         Specified in DAISEX vegetation data files.           CROP.TOTAL.DRYMATTER         Dry matter content of total plant in weight %         Specified in DAISEX vegetation data files.           CROP.TOTAL.DRYMATTER         Dry matter content of total plant in %         Specified in DAISEX vegetation data files.           CROP.TOTAL.DRYMATTER         Dry matter content of total plant in %         Specified in DAISEX vegetation data files.           CROP.TOTAL.DRYMATTER         Dry matter content of total plant in %         Specified in DAISEX vegetation data files.           DATETIME         Jan. 1, 2000 at 00:00:00 hrs = DATETIME 0.000000         DATETIME 0.000000           DAY.OF.YEAR         Day 1 is January 1st.at 24hrs.         DAY 0F.YEAR           DEPTH         Water depth         DEPTH.KD	CROP.STEM.WEIGHT		Specified in DAISEX vegetation data files.
CROP.STEM.DRYMATTER         Dry matter content of stem in %         Specified in DAISEX vegetation data files.           CROP.TOTAL.WEIGHT         Weight in grammes of total plant (use with mode FRESH or DRY)         Specified in DAISEX vegetation data files.           CROP.TOTAL.WEIGHT         Weight in grammes of total plant (use with mode FRESH or DRY)         Specified in DAISEX vegetation data files.           CROP.TOTAL.MOISTURE         Water content of total plant in weight %         Specified in DAISEX vegetation data files.           CROP.TOTAL.DRYMATTER         Dry matter content of total plant in weight %         Specified in DAISEX vegetation data files.           CROP.TOTAL.DRYMATTER         Dry matter content of total plant in %         Specified in DAISEX vegetation data files.           CROP.TOTAL.DRYMATTER         Dry matter content of total plant in %         Specified in DAISEX vegetation data files.           DATETIME         Day atter content of total plant in %         Specified in DAISEX vegetation data files.           DATETIME         Jan. 1, 2000 at 00:00:00 hrs = DATETIME 0.000000         DATETIME 0.000000           DAY.OF.YEAR         Day 1 is January 1st.at 24hrs.         Day 1 is January 1st.at 24hrs.           DEPTH         Water depth         DEPTH.	CROP.STEM.MOISTURE		Specified in DAISEX vegetation data files.
CROP.TOTAL.WEIGHT       with mode FRESH or DRY)       Specified in DAISEX vegetation data files.         CROP.TOTAL.MOISTURE       Water content of total plant in weight %       Specified in DAISEX vegetation data files.         CROP.TOTAL.DRYMATTER       Dry matter content of total plant in %       Specified in DAISEX vegetation data files.         CROP.TOTAL.DRYMATTER       Dry matter content of total plant in %       Specified in DAISEX vegetation data files.         DATETIME       Dry matter content of total plant in %       Specified in DAISEX vegetation data files.         DATETIME       Day 1, 2000 at 00:00:00 hrs =       DATETIME 0.000000         DAY.OF.YEAR       Day 1 is January 1st.at 24hrs.       Day 1 is January 1st.at 24hrs.         DEPTH       Water depth       Water depth	CROP.STEM.DRYMATTER	Dry matter content of stem in %	Specified in DAISEX vegetation data files.
CROP.TOTAL.MOISTURE       Water content of total plant in weight %       Specified in DAISEX vegetation data files.         CROP.TOTAL.DRYMATTER       Dry matter content of total plant in %       Specified in DAISEX vegetation data files.         DATETIME       ENVISAT day in MJD2000, meaning that Jan. 1, 2000 at 00:00:00 hrs = DATETIME 0.000000       ENVISAT day in MJD2000, meaning that Jan. 1, 2000 at 00:00:00 hrs = DATETIME 0.000000         DAY.MISSION.ELAPSED       Mission start (e.g., launch) = day 0         DAY.OF.YEAR       Day 1 is January 1st.at 24hrs.         DEPTH       Water depth         DEPTH.KD	CROP.TOTAL.WEIGHT		Specified in DAISEX vegetation data files.
CROP.TOTAL.DRYMATTER       Dry matter content of total plant in %       Specified in DAISEX vegetation data files.         DATETIME       ENVISAT day in MJD2000, meaning that Jan. 1, 2000 at 00:00:00 hrs = DATETIME 0.000000       DAY.MISSION.ELAPSED         DAY.MISSION.ELAPSED       Mission start (e.g., launch) = day 0         DAY.OF.YEAR       Day 1 is January 1st.at 24hrs.         DEPTH       Water depth         DEPTH.KD       Vater depth	CROP.TOTAL.MOISTURE		Specified in DAISEX vegetation data files.
DATETIME         Jan. 1, 2000 at 00:00:00 hrs = DATETIME 0.000000           DAY.MISSION.ELAPSED         Mission start (e.g., launch) = day 0           DAY.OF.YEAR         Day 1 is January 1st.at 24hrs.           DEPTH         Water depth           DEPTH.KD         Vater depth	CROP.TOTAL.DRYMATTER	Dry matter content of total plant in %	Specified in DAISEX vegetation data files.
DAY.MISSION.ELAPSED     Mission start (e.g., launch) = day 0       DAY.OF.YEAR     Day 1 is January 1st.at 24hrs.       DEPTH     Water depth       DEPTH.KD	DATETIME	Jan. 1, 2000 at 00:00:00 hrs =	
DAY.OF.YEAR Day 1 is January 1st.at 24hrs. DEPTH Water depth DEPTH.KD	DAY MISSION FLAPSED		
DEPTH Water depth DEPTH.KD			
DEPTH.KD			
DEPTH.SEA.FLOOR Depth of the Sea Floor		, 	
	DEPTH.SEA.FLOOR	Depth of the Sea Floor	

DATA_VARIABLES	Comment	Debate
(Variable Name)		
DEPTH.SEA.OPT	OPT depth of samples	
DEPTH.SECCHI	Can be dependent or independent. As independent variable it has values 0, 0.5 and 1	
DISCOLOUR.CODE	possible values according to MAVT definition	
DISTANCE		
EMISSIVITY		Specified in ESA CDB work statement for DAISEX.
FLAG.ABSOA.CONT		
FLAG.ABSOA.DUST		
FLAG.CASE2.ANOM		
FLAG.CASE2.S		
FLAG.CASE2.Y FLAG.TARGET		
FLUORESCENCE		
FLUORESCENCE.687	687 nm band	AIRFLEX
FLUORESCENCE.760	760 nm band	AIRFLEX
FLUORESCENCE.RATIO.687.76		
0	RF/FRF ratio, F687/F760	AIRFLEX
FOAM	Text entrie only, description of Foam and other Sea Surface Conditions	
GRAVITY		Indicated in ESAG02 documentation
H2.COLUMN H2.CONCENTRATION		
H2.CONCENTRATION H2CO.COLUMN		
H2CO.COLUMN.AMF	air-mass factor	
H2CO.CONCENTRATION	Formaldehyde	
H2CO.CONCENTRATION.AMF	air mass factor	
H2CO.CONCENTRATION.AVK	averaging kernel	
H2O.ABOVE.CLOUD	Water vapour content above clouds	
H2O.COLUMN		
H2O.COLUMN.AMF	air-mass factor	
H2O.CONCENTRATION	Water Vapour	
H2O.CONCENTRATION.AMF	air mass factor	
H2O.CONCENTRATION.AVK	averaging kernel	
	Linuid Mater Content	
H2O.LIQUID.CONCENTRATION H2O.LIQUID.PATH	Liquid Water Content Liquid Water Path	
H2O2.COLUMN		
H202.CONCENTRATION		
HBr.COLUMN		
HBr.CONCENTRATION		
HCFC22.COLUMN		
HCFC22.CONCENTRATION		
HCHO.COLUMN		
HCHO.CONCENTRATION		
HCI.COLUMN	(De not confine the laws 1 th	
HCI.CONCENTRATION	(Do not confuse the lower case L with a capital I)	
HCN.COLUMN		
HCN.CONCENTRATION	Hydrogen cyanide	
HCO.CONCENTRATION HDO.COLUMN		
HDO.CONCENTRATION		
HEADING	Compass heading	
HEAVE		
HF.COLUMN		
HF.CONCENTRATION		
HNO3.COLUMN		
HNO3.COLUMN.AMF	air-mass factor	
HNO3.CONCENTRATION		
HNO3.CONCENTRATION.AMF	air mass factor	
	averaging kernel	
HNO4.COLUMN.AMF HNO4.CONCENTRATION		
	1	

DATA_VARIABLES	Commont	Debate
(Variable Name) HO2.COLUMN	Comment	Debale
H02.COLUMIN H02.CONCENTRATION		
HO2NO2.COLUMN		
HO2NO2.CONCENTRATION		
HOBr.COLUMN		
HOBr.CONCENTRATION		
HOCI.COLUMN		
HOCI.CONCENTRATION HONO.COLUMN		
HONO.CONCENTRATION		
HUMIDITY		
HUMIDITY.RELATIVE	Relative humidity	
ICE.THICKNESS		Indicated in ESAG02 documentation
ICE.FREEBOARD.HEIGHT		Indicated in ESAG02 documentation
		AIRFLEX
INDEX.NDVI IO.COLUMN		AIRFLEX
IO.CONCENTRATION		
IRRADIANCE.DOWNWELLED	Downwelling irradiance	
IRRADIANCE.DOWNWELLED.S		
URFACE		
IRRADIANCE.SURFACE	Surface irradiance	
IRRADIANCE.UPWELLED	Upwelling irradiance	
		Specified in DAISEX vegetation data files.
		MDB20040228: What is this?
LAI	Leaf Area Index, DIMENSIONLESS	NILU 20040325: See http://io.uv.es/projects/daisex/instr/instrs.htm
		and http://www.licor.com/env/PDF_Files/LAI2000_1
		50dpi.pdf
LATITUDE	(Modeless), Latitude North	
LATITUDE.EQUIVALENT.PV		
LATITUDE.INSTRUMENT	(Modeless), Latitude of the Instrument (North)	
LAYER		
LEVEL		
LONGITUDE	(Modeless) Longitude East	
LONGITUDE.INSTRUMENT	(Modeless) Longitude (East) of the Instrument	
MeO.COLUMN		
MeO.CONCENTRATION		
MeOCI.CONCENTRATION MeOH.COLUMN		
MeOH.CONCENTRATION		
MeONO2.COLUMN		
MeONO2.CONCENTRATION		
MeOO.COLUMN		
MeOOH.CONCENTRATION		
N.CONCENTRATION		
N2.COLUMN		
N2.CONCENTRATION		
N2O.COLUMN		
N2O.COLUMN.AMF	air-mass factor	
N2O.CONCENTRATION N2O.CONCENTRATION.AMF	oir mars fastar	
N2O.CONCENTRATION.AMP	air mass factor averaging kernel	
N205.COLUMN		
N205.CONCENTRATION	dinitrogenpentoxide	
NCO.COLUMN		
NCO.CONCENTRATION		
NH3.COLUMN		
	Nootily cost Cloud (All C)	
NLC.BOTTOM.HEIGHT NLC.BOTTOM.PRESSURE	Noctilucent Cloud (NLC)	

DATA_VARIABLES	Commont	Dobato
(Variable Name)	Comment	Debate
NLC.LAYER.HEIGHT		
NLC.LAYER.THICKNESS NLC.LAYER.TRANSMISSION		
NLC.OPTICAL.THICKNESS		
NLC.TOP.HEIGHT		
NLC.TOP.PRESSURE		
NO.COLUMN		
NO.CONCENTRATION		
NO2.COLUMN NO2.COLUMN.AMF		
NO2.CONCENTRATION	air-mass factor nitrogen dioxide	
NO2.CONCENTRATION	air mass factor	
NO2.CONCENTRATION.AVK	averaging kernel	
NO3.COLUMN		
NO3.COLUMN.AMF	air-mass factor	
NO3.CONCENTRATION.AMF NO3.CONCENTRATION.AVK	air mass factor averaging kernel	
NOY.COLUMN		
NOY.COLUMN.AMF	air-mass factor	
NOY.CONCENTRATION		
NOY.CONCENTRATION.AMF	air mass factor	
NOY.CONCENTRATION.AVK	averaging kernel	
O.1D.CONCENTRATION O.3P.COLUMN		
0.3P.CONCENTRATION		
O2.COLUMN		
O2.COLUMN.AMF	air-mass factor	
O2.CONCENTRATION		
O2.CONCENTRATION.AMF	air mass factor	
O2.CONCENTRATION.AVK	averaging kernel	
O3.COLUMN O3.COLUMN.AMF	air-mass factor	
O3.CONCENTRATION	Ozone	
O3.CONCENTRATION.AMF	air mass factor	
O3.CONCENTRATION.AVK	averaging kernel	
O4.COLUMN		
O4.CONCENTRATION		
OCIO.COLUMN OCIO.COLUMN.AMF	oir maga factor	
	air-mass factor (Do not confuse the small L with a capital	
OCIO.CONCENTRATION		
OCIO.CONCENTRATION.AMF	air mass factor	
OCIO.CONCENTRATION.AVK	averaging kernel	
OCS.COLUMN	-	
	Carbonyl sulfide	
OH.COLUMN OH.CONCENTRATION		
OIO.COLUMN		
OIO.CONCENTRATION		
PAN		
PAN.COMPLEX		
PAR	Photosyntetically available radiation	
PHYTOPLANKTON.PIGMENTS PITCH		
PIXEL.NUMBER		SEN2FLEX
		Indicated in ESAG02 documentation for LCR
		gravimeter data.
	Platform stabilisation data for ESAG0.	MDB 20042028: Explain
	Combine with mode X, Y or Z if	NILU 20040325: We do not know if this is
PLATFORM.ACCELLERATION	appropriate. In other cases, modes	intended to describe movement of the aircraft
	PITCH, ROLL or YAW may also be used	platform relative to a global coordinate system,
		or movement of a stabilised instrument platform
		relative to an aircraft coordinate system. These variable names may potentially also be of use
		for image geo-referencing?
		· ·

DATA VARIABLES		
(Variable Name)	Comment	Debate
PMC.BOTTOM.HEIGHT	Polar Mesospheric Cloud (PMC)	
PMC.BOTTOM.PRESSURE		
PMC.LAYER.HEIGHT		
PMC.LAYER.THICKNESS		
PMC.LAYER.TRANSMISSION		
PMC.OPTICAL.THICKNESS		
PMC.TOP.HEIGHT		
PMC.TOP.PRESSURE POTENTIAL.VORTICITY		
PRESSURE	Pressure	
PRESSURE.SURFACE	i ressure	
PRESSURE.WATER		
PSC.BOTTOM.HEIGHT	Polar Stratospheric Cloud (PSC)	
PSC.BOTTOM.PRESSURE		
PSC.LAYER.HEIGHT		
PSC.LAYER.THICKNESS		
PSC.LAYER.TRANSMISSION		
PSC.OPTICAL.THICKNESS		
PSC.TOP.HEIGHT PSC.TOP.PRESSURE		
RADAR.BRIGHTNESS	SAR image intensity	For campaign EMAC in CDB
RADAR.BRIGHTNESS.L	SAR image intensity, L-band	Combine with polarity mode POL.xx
RADAR.BRIGHTNESS.C	SAR image intensity, C-band	Combine with polarity mode POL.xx
RADAR.BRIGHTNESS.X	SAR image intensity, X-band	Combine with polarity mode POL.xx
RADIANCE		
RADIANCE.DOWNWELLED	Downwelled radiance	
RADIANCE.DOWNWELLED.SK		
RADIANCE.SQUARED RADIANCE.UPWELLED		
RADIANCE.UPWELLED	Upwelling radiance distance for e.g. radar, not [min-max]	Indicated in ESAG02 documentation
REFLECTANCE		Indicated in LSAGO2 documentation
REFLECTANCE.687	687 nm band	AIRFLEX
REFLECTANCE.760	760 nm band	AIRFLEX
REFLECTANCE.531	531 nm band	AIRFLEX
REFLECTANCE.570	570 nm band	AIRFLEX
REFLECTANCE.RHOW		
RELAZ	Relative Azimuth Transmittance	
RHOW ROLL	p\'w – water-leaving reflectance	
SALINITY	Salinity	
SEA.STATE	Cannity	
SF6.COLUMN		
SF6.CONCENTRATION		
SIGNAL		
SIGNAL.NOISE.RATIO	Signal to noise ratio	
SIGNIFICANT.WAVE.HEIGHT		
		Specified in DAISEX vegetation data files.
	Textual info on sampling sit. Use short	MDB20040228: No
SITE.NAME	name, and include verbose info in	1010020040220. 110
	comment or description fields.	NILU 20040325: Independent variable name
		needed to describe name of sampling site
		Specified in DAISEX vegetation data files.
	Tester Category B. S. M. S. M.	
SITE.ZONE	Textual info on sampling sit. Use short name, and include verbose info in	MDB20040228: No
SITE.ZONE	comment or description fields.	NILU 20040325: Independent variable name
		needed to indicate named position within
		sampling site
		Specified in DAISEX vegetation data files.
	Textual info on sampling site. Use short	MDB20040228: No
SITE.FIELD	name, and include verbose info in comment or description fields.	NILU 20040325: Independent variable name
	comment of description fields.	needed to indicate named position within
		sampling site
	·	

DATA_VARIABLES (Variable Name)	Comment	Debate
		Specified in DAISEX vegetation data files.
SITE.CROP	Textual info on sampling site. Use short name, and include verbose info in	MDB20040228: No
	comment or description fields.	NILU 20040325: Independent or dependent variable name needed to describe crop at this part of sampling site
		Specified in DAISEX vegetation data files.
SITE.POINT	Textual info on sampling site. Use short name, and include verbose info in	MDB20040228: No
	comment or description fields.	NILU 20040325: Independent variable name needed to indicate named sampling points within sampling site
		Specified in DAISEX vegetation data files.
SITE.DESCRIPTION	Short descriptive string that may be used as free-text DEPENDENT or INDEPENDENT variable	MDB20040228: No
		NILU 20040325: Dependent variable name needed to describe a sampling site Specified in DAISEX vegetation data files.
		Specified in DAISEX vegetation data files.
SITE.X	X size of sampling site in meters. Add orientation and other georeferencing info	MDB20040228: No
	in comment or description fields.	NILU 20040325: Independent variable name needed to indicate position in local coordinate system within sampling site
		Specified in DAISEX vegetation data files.
SITE.Y	Y size of sampling site in meters. Add orientation and other georeferencing info	MDB20040228: No
	in comment or description fields.	NILU 20040325: Independent variable name needed to indicate position in local coordinate system within sampling site
SKY.CODE	possible values according to MAVT definition	
SKY.CONDITION SKY.RADIANCE.DISTRIBUTION		
SM SM	Suspended matter (marine use)	
SO2.COLUMN		
SO2.COLUMN.AMF	air-mass factor	
SO2.CONCENTRATION		
SO2.CONCENTRATION.AMF SO2.CONCENTRATION.AVK	air mass factor averaging kernel	
SOIL.DEPTH	averaging kerner	SEN2FLEX
SOIL.WEIGHT	Use mode FRESH or DRY	Specified in DAISEX vegetation data files.
SOIL.MOISTURE	Use mode FRESH or DRY	Specified in DAISEX vegetation data files.
SOIL.ROUGHNESS	Combine with direction MODE (X or Y) and add orientation and other georeferencing info in comment or	Specified in DAISEX vegetation data files.
SPECTRAL.ABSORPTION.COE	description fields.	
FFICIENT SPECTRAL.BACKSCATTER.CO	Spectral absorption coefficient Spectral backscattering coefficient	
EFFICIENT SPECTRAL.BEAM.ATTENUATI	Spectral beam attenuation coefficient	
ON.COEFFICIENT	Velocity (also see VELOCITY.X,	
	VELOCITY.Y and VELOCITY.Z, which can be combined with modes like	
SPEED	GPS.INTEGRATED.KALMAN.FILTERED	
SPM	Suspended particulate matter	
SPRING.TENSION	(atmospheric use) Platform stabilisation data for ESAG02	Indicated in ESAG02 documentation
SURFACE.CODE	possible values according to MAVT definition	
SURFACE.CONDITION	Text entries only	
SWELL.DIRECTION SWELL.HEIGHT		

DATA_VARIABLES	Comment	Debate
(Variable Name)		Debale
	Temperature	
TEMPERATURE.AIR	Brightness Temperature. DAISEX will use	
TEMPERATURE.BRIGHTNESS	these with modes SKY or TRANSECT	Indicated in DAISEX documentation
TEMPERATURE.BUCKET	Bucket Temperature (Ship use)	
TEMPERATURE.INTERNAL.BO X		
TEMPERATURE.INTERNAL.INS TRUMENT		
TEMPERATURE.LAND.SURFAC E		
TEMPERATURE.RADIOMETRIC		Indicated in DAISEX documentation
TEMPERATURE.SEA.SUBSURF ACE		
TEMPERATURE.SEA.SURFACE		
TEMPERATURE.WATER		
ТНЕТА	Potential Temperature	Indicated in DAISEX documentation
		MDB 20040228: Explain?
TRANSECT.NAME	Use in DAISEX GCU-data. Use to define a transect (a straight path to fly over a groundbased sampling site)	NILU 20040326: Definition of TRANSECT given in the comment field. We need TRANSECT as a variable name to declare a transect by name and initial/final positions. We also need TRANSECT as a mode to indicate that some other variable is measured in a profile along a transect.
TRANSECT.LATITUDE	Use to define start and end position of a transect (with modes INITIAL and FINAL)	
TRANSECT.LONGITUDE	Use to define start and end position of a transect (with modes INITIAL and FINAL)	
TROPOSPHERIC.DELAY		
TSM.CONCENTRATION	Total suspended matter (combine with DRYW,B442)	
UV.INDEX	UV Index	
VEGETATION.INDEX		
VELOCITY	Can be combined with modes like X, Y or Z	Indicated in ESAG02 documentation
VELOCITY.ANGULAR	Can be combined with modes like PITCH, ROLL or YAW	Indicated in ESAG02 documentation
VELOCITY.ANGULAR.PITCH	Can be combined with modes like FREE.INERTIAL or GPS.INTEGR.KALMAN.FILT.INERTIAL	Indicated in ESAG02 documentation
VELOCITY.ANGULAR.ROLL	Can be combined with modes like FREE.INERTIAL or GPS.INTEGR.KALMAN.FILT.INERTIAL	Indicated in ESAG02 documentation
VELOCITY.ANGULAR.YAW	Can be combined with modes like FREE.INERTIAL or GPS.INTEGR.KALMAN.FILT.INERTIAL	Indicated in ESAG02 documentation
VELOCITY.X	Can be combined with modes like FREE.INERTIAL or GPS.INTEGR.KALMAN.FILT.INERTIAL	Indicated in ESAG02 documentation
VELOCITY.Y	Can be combined with modes like FREE.INERTIAL or GPS.INTEGR.KALMAN.FILT.INERTIAL	Indicated in ESAG02 documentation
VELOCITY.Z	Can be combined with modes like FREE.INERTIAL or GPS.INTEGR.KALMAN.FILT.INERTIAL	Indicated in ESAG02 documentation
VISIBILITY	WMO codes	
VMG		
WAVE.DIRECTION WAVE.HEIGHT		
WAVE.HEIGHT WAVE.PERIOD		
WAVE.FERIOD WAVE.TYPE		
WAVELENGTH		
WAVELENGTH.CENTRAL	Central wavelength of the instrument channels	Requested for the Sparc2004 campaign
WAVELENGTH.FWHM	Full-Width-Half-Maximum spectral resolution –wavelength- of the instrument channels	Requested for the Sparc2004 campaign

DATA_VARIABLES (Variable Name)	Comment	Debate
WAVENUMBER		
WIND.DIRECTION	Wind direction	
WIND.SPEED		
YS	Yellow substance absorption	
YSBPA	Yellow substance and bleached particle	
ISBEA	absorption	

# Table 4.2.7b: DATA\_VARIABLES Variable mode (not used for DATETIME, ALTITUDE, LATITUDE AND LONGITUDE).

DATA_VARIABLES (Variable Mode)	Comment	Debate
A442	optical method for determination of	
	Chl.2.Index	
ABSORPTION ALONG.TRACK		
APRIORI		
ASSIMILATION	Chemical data assimilation	
AZIMUTH	Use with ANGLE	Indicated in DAISEX data file ANGLE.TXT, see reference under ANGLE in table 4.2.7a
BACKSCATTER		
B442	optical method for determination of TSM	
BBC??	Black Body Cavity, where ?? is 00 to 99	
BOLTZMANN	method for LIDAR temperature retrieval	
BULK	Use with TEMPERATURE to get Bulk Sea Surface temperature (SST)	
COLLOCATED	Bain ood Sandoo tomporataro (SOT)	
DECLINATION		
DIFFSLANT.EMISSION DIFFSLANT.LIMB		
DIFFSLANT.LUNAR		
DIFFSLANT.SOLAR		
DIFFSLANT.STELLAR		
DIFFSLANT.NADIR		
DIFFSLANT.ZENITH		
		Indicated in DAISEX vegetation data files.
DRY	Used for crop characterisation (opposite of FRESH)	MDB 20040228: Is this a mode?
		NILU 20040326: Yes, we believe so.
DRYW	method for determination of TSM	
ELEVATION		
EMISSION		
		Indicated in DAISEX vegetation data files.
FINAL	Use with DAISEX transect LATITUDE and LONGITUDE	MDB 20040228: Is this a mode?
		NILU 20040326: Yes, we believe so.
FOV	Field of View of the instrument	Use e.g. ANGEL.VIEW_FOV_START and ANGLE.VIEW_FOV_STOP
FREE.INERTIAL	Use with aircraft position, velocity or attitude.	Indicated in ESAG02 Raw Data Report for use with INS data
		Indicated in DAISEX vegetation data files.
FRESH	Used for crop characterisation (opposite of DRY)	MDB 20040228: Is this a mode?
		NILU 20040326: Yes, we believe so.
GPS.INTEGR.KALMAN.FILT.INERTIAL	Use with aircraft position, velocity or attitude.	Indicated in ESAG02 Raw Data Report for use with INS data
		Indicated in DAISEX vegetation data files.
INITIAL	Use with DAISEX transect LATITUDE and LONGITUDE	MDB 20040228: Is this a mode?
	anu LONGITODE	NILU 20040326: Yes, we believe so.
INSITU		
INTERFEROGRAMME	to be used with PATH.DIFFERENCE	
HPLC	method for determination of Chl.2.Index	
	method for LIDAR temperature retrieval	
LIMB LINEWIDTH	method for LIDAR temperature retrieval	
LUNAR	with reference to the moon	
LUNAR.OCCULTATION	With reference to the moon\'s occultation	
NADIR		
OFFAXIS	Off-axis	

DATA_VARIABLES (Variable Mode)	Comment	Debate
PARALLEL	Reference to parallel polarisation	
PERPENDICULAR	Reference to perpendicular polarisation	From ESAG02 documentation
		MDB 20040228: Is this different fromATTITUDE.PITCH?
PITCH	Attitude angle	NILU 20040324: ATTITUDE.PITCH is a complex name, that can be combined with modes like OFFSET (which may incidentally become a DESCRIPTOR instead), or others. We are currently not certain what is needed by the community. If we need to reference both a global coordinate system and a local one inside an aircraft, more work may be needed to define this properly.
		Use with ACCELLERATION.ANGULAR.
POL.HH	Polarity for Radar imaging (usable for others?)	Combine with RADAR.BRIGHTNESS.x
POL.VV	Polarity for Radar imaging (usable for others?)	Combine with RADAR.BRIGHTNESS.x
POL.HV	Polarity for Radar imaging (usable for others?)	Combine with RADAR.BRIGHTNESS.x
POL.VH	Polarity for Radar imaging (usable for others?)	Combine with RADAR.BRIGHTNESS.x
		From ESAG02 documentation
ROLL	Attitude angle	MDB 20040228: Is this different fromATTITUDE.ROLL? NILU 20040324: ATTITUDE.ROLL is a complex name, that can be combined with modes like OFFSET (which may incidentally become a DESCRIPTOR
ROLL		instead), or others. We are currently not certain what is needed by the community. If we need to reference both a global coordinate system and a local one inside an aircraft, more work may be needed to define this properly.
SAMPLE		Use with ACCELLERATION.ANGULAR.
SKIN	Use with TEMPERATURE to get Skin Sea Surface temperature (SST)	
		Indicated in DAISEX temperature data files.
		MDB 20040228: Explain context
SKY	Use with BRIGHTNESS.TEMPERATURE	NILU 20040326: Brightness temperature is measured with the sonde pointing to the sky, or to the surface. Angle ZENITH or some specific angle from ZENITH is also used. The README.TXT file indicates the mode TRANSECT, we do not know the significance of this.
SLANT.EMISSION SLANT.LIMB		
SLANT.LUNAR		
SLANT.SOLAR SLANT.STELLAR		
SLANT.NADIR		
SLANT.ZENITH	With reference to the sur	
SOLAR SOLAR.OCCULTATION	With reference to the sun With reference to the solar occultation	
SP	spectrophotometic method for	
STELLAR	determination of Chl.2.Index With reference to a star	

82

DATA_VARIABLES (Variable Mode)	Comment	Debate
STELLAR.OCCULTATION	With reference to a star occultation	
SURFACE	Use with BRIGHTNESS.TEMPERATURE	Indicated in DAISEX temperature data files. NILU 20040326: Brightness temperature is measured with the sonde pointing to the sky, or to the surface. Angle ZENITH or some specific angle from ZENITH is also used. The README.TXT file indicates the mode TRANSECT, we do not know the significance of this.
TILT TOA	Top Of Atmosphere	
TRANSECT	Use with BRIGHTNESS.TEMPERATURE	Indicated in DAISEX temperature data files. MDB 20040228: Explain context NILU 20040326: Brightness temperature is measured with the sonde pointing to the sky, or to the surface. Angle ZENITH or some specific angle from ZENITH is also used. The README.TXT file indicates the mode TRANSECT, we do not know the significance of this.
	velocity component	significance of this.
	Dobson/Brewer specific profiling	
UMKEHR	technique	
UNPOLARISED		
V	velocity component	
VERTICAL		
VERTICAL.EMISSION		
	vertical column retrieved from limb data	2
	direct our observations	
VERTICAL.SOLAR VERTICAL.SOLAR.FOCUS	direct-sun observations	
VERTICAL.SOLAR.FOCUS	sun-focus observations	
VERTICAL.ZENITH		
W	velocity component	
x	Velecky compenent	
Y		
YAW	Attitude angle	From ESAG02 documentation MDB 20040228: Is this different fromATTITUDE.YAW? NILU 20040324: ATTITUDE.YAW is a complex name, that can be combined with modes like OFFSET (which may incidentally become a DESCRIPTOR instead), or others. We are currently not certain what is needed by the community. If we need to reference both a global coordinate system and a local one inside an aircraft, more work may be needed to define this properly.
7		Use with ACCELLERATION.ANGULAR.
z zenith	Use with ANGLE	Indicated in DAISEX data file ANGLE.TXT, see reference under ANGLE in table 4.2.7a

DATA_VARIABLES (Variable Descriptor)	Comment	Debate
APPARENT		
ASTRONOMICAL		
BEGIN		
CONTRIBUTION	relative contribution e.g. of apriori profile to retrieved profile	
DETECTIONLIMIT		
DIFF.MODEL.OBS	Difference Model - Observed	
DIFF.SAT.BUOY	Difference Satellite - Observed by buoy	
DIFF.SAT.OBS	Difference Satellite - Observed by other instrument	
END	modumont	
MAX	Maximum value of a set of variables	
MEAN	Average	
MEASUREMENT.SPACING	space between grid points (note the difference with resolution).	
MEDIAN	Median	
MIN	Minimum value of a set of variables	
	Difference between ideal and actual mounting angle when an instrument is mounted on a platform. Use with ATTITUDE.PITCH. ATTITUDE.ROLL and	Offset angles discussed for the Riegl Lidar in
OFFSET	ATTITUDE. YAW for correction constants. Other uses (linear offsets) are also conceivable, but currently not specified.	the ESAG02 documentation.
REGISTRATION.ACCURACY	use with e.g. ALTITUDE for absolute accuracy of altitude values	
RESOLUTION	closest distance between points that can be distinguished.	
RESOLUTION.ALTITUDE		
RESOLUTION.TIME		
RESOLUTION.X		
RESOLUTION.Y		
SATURATION		
START		
STOP		
UNCERTAINTY.RANDOM	Random uncertainty	
UNCERTAINTY.RELATIVE	Relative uncertainty	
UNCERTAINTY.RMS	Root mean square uncertainty	
UNCERTAINTY.STDEV	1 sigma (standard deviation) uncertainty	
UNCERTAINTY.SYSTEMATIC	Systematic uncertainty == accuracy	
UNCERTAINTY.TOTAL	Total uncertainty	
WHITEREFERENCE	For use in radiometric measurements of white reference	

# Table 4.2.7c: Variable descriptor (optional).

# A4.2.8 DATA\_START\_DATE

The Global Attribute **DATA\_START\_DATE** specifies the earliest/first measurement date found in the current data file. The date/time format to be used is MJD2000 with fractional days. For resolution in seconds, MJD is to be reported with 6 digits behind the decimal point, for milliseconds 9 decimals should be used.

# ATTENTION

# An appropriate number of digits after the decimal must be reported to properly represent the desired time resolution

Type:	DOUBLE
Format:	MJD2000 date time specification
Entry:	Single field
Example:	DATA_START_DATE = 800.348678

# A4.2.9 DATA\_FILE\_VERSION

The Global Attribute **DATA\_FILE\_VERSION** specifies the version of the file submitted to the database.

# ATTENTION

DATA\_VERSION begins with 001 (leading zeroes), each new version should be incremented by 1. Files submitted out of this sequence will be rejected.

Type:INTEGERFormat:DDD with leading zeroes.Entry:Single fieldExample:DATA\_FILE\_VERSION = 003

# A4.2.10 DATA\_MODIFICATIONS

The Global Attribute **DATA\_MODIFICATIONS** describes the data modification history of **DATA\_VERSION** found in the data file. Detail of the information is up to the discretion of the data originator.

Type:	STRING
Format:	Free format
Entry:	Single field
Example:	DATA_MODIFICATIONS = Version 002, uses the pump
	correction table of Komhyr (1986).

# A4.2.11 DATA\_CAVEATS

The optional Global Attribute **DATA\_CAVEATS** refers to potential caveats with the data in the current data file.

Type:	STRING
Format:	Free format
Entry:	Single field
Example:	DATA_CAVEATS = This is near real-time data, final revised data
-	will be available within 3 months.

#### A4.2.12 DATA\_RULES\_OF\_USE

The optional Global Attribute **DATA\_RULES\_OF\_USE** entry is the PI's (the data owner) guidelines for the data usage.

# NOTE

This entry is usually guided through a specific project data protocol.

Type:	STRING
Format:	Free format
Entry:	Single field
Example:	DATA_RULES_OF_USE = Refer to Envisat Cal/Val data
-	protocol, for more information contact <u>nadirteam@nilu.no</u> .

#### A4.2.13 DATA\_ACKNOWLEDGEMENT

The optional Global Attribute **DATA\_ACKNOWLEDGEMENT** is the PI's 'desired' acknowledgement of the data when used in publications, presentations, etc.

Type:STRINGFormat:Free formatEntry:Single fieldExample:DATA\_ACKNOWLEDGEMENT = We thank G. Braathen<br/>(WMO) for providing us with the revised ozonesonde data from<br/>Orland.

#### A4.3 File attributes

The global **File Attributes** provide detailed description of the data file. These attributes include the file name and generation date, the names of projects that have access to the file, and the version of the metadata used in the given file.

#### A4.3.1 FILE\_NAME

The Global Attribute **FILE\_NAME** is the current data file name. The file should always have the same official name at the NADIR data centre as that used by the DO (to prevent errors when updating files). The name must therefore be generated by the PI, DO or DS according to the following rules:

# ATTENTION

The file name is always set in lower case, even if the fields it contains are capitalised.

Type:STRINGFormat:FILE\_NAME must be constructed using 6 underscore<br/>separated Global Attributes + the correct file extension:The DATA\_DISCIPLINE subclass entry from Table 4.2.2c<br/>The DATA\_SOURCE entry from Section 4.2.5<br/>The DATA\_LOCATION entry from Table 4.2.4<br/>The DATA\_TYPE entry from Section 4.2.6<br/>The DATA\_STARTDATE entry from Section 4.2.8, but<br/>converted to ISO format.<br/>The DATA\_VERSION entry from Section 4.2.9<br/>The .hdf file extension (referring in this case to the HDF file<br/>format).

Entry:	Lower case, underscore separated + ".hdf"
Example:	FILE_NAME
	=groundbased_uvvis.saoz_nilu002_jungfraujoch_h2_19990301t110000z_001.hdf

... illustrating how a NILU instrument could operate at Jungfraujoch without creating identification problems in the metadata or the file naming.

The so-called non-HDF data that is possible to upload through the CDB web portal does not necessarily have the .hdf ending. The user does not have to create the correct file name since the file is automatically renamed by the system upon insertion in the database. The file is renamed according to the metadata entries provided by the user, but the original file extension (e.g. .gif) is not changed.

# A4.3.2 FILE\_GENERATION\_DATE

The Global Attribute **FILE\_GENERATION\_DATE** is the date of generation of the current file and is to be reported in MJD2000 or iso-format.

Type:	DOUBLE
Format:	MJD2000 or ISO8106 date/time specification
Entry:	Single field
Example:	FILE_GENERATION_DATE = 890.857575

# A4.3.3 FILE\_ACCESS

The Global Attribute **FILE\_ACCESS** is a multi-field character string referring to the file project association at the NADIR data centre. FILE\_ACCESS is used to define what campaigns in the CDB system that should have access to the file.

Type:	STRING
Format:	<pre>project_1; project_2, project_3,, project_n</pre>
Entry:	Multiple fields separated by semicolons
Example:	FILE_ACCESS = CALVAL; SEN2FLEX; THESEO

Table 4.3.3:	Allowable project names and equivalent FILE_ACCESS currently
	active at NADIR data centre.

FILE_ACCESS (Group Access Rights)	Comment
AQUIFER	Multisensor study in Tunisia to improve water management
ARCHIVE	Pseudo project with files removed from main data directory
BACCHUS	Wine crop surveilance in Frascati
CALVAL	ENVISAT Cal/Val Data Centre
CDBTEST	Test campaign for CDB system
COSE	COSE - Compilation of Atmospheric Observations in Support of Satellite Measurements over Europe
DAISEX	CDB Demo Campaign
EMAC	CDB Campaign
ESAG02	CDB Demo Campaign
EQUAL	Currently uses AOID1111 under CALVAL
LARA	CDB Demo Campaign
NDSC	Network for the Detection of Stratospheric Change
PUBLIC	Unrestricted access to the data
SAREX	South American Radar Experiment
SEN2FLEX	CDB campaign
SPARC04	SPARC 2004
THESEO	

# A4.3.4 FILE\_PROJECT\_ID

The Global Attribute **FILE\_PROJECT\_ID** is a multi-field string defining the custom projects that have access to the file. The Envisat Cal/Val campaign requires the AOID responsible for providing the file to be given here, other projects should use the affiliation acronym of the data submitter.

For Envisat only one Envisat Cal/Val FILE\_PROJECT\_ID is allowed.

Type:	STRING
Format:	id_1; id_2; id_3;; id_n
Entry:	Multiple fields separated by semicolons, but a single entry in the
	Envisat Cal/Val project
Example:	$FILE_PROJECT_ID = AOID126$

# A4.3.5 FILE\_ASSOCIATION

The optional Global Attribute **FILE\_ASSOCIATION** is a multi-field character string defining the file's other associations such as National Programs, special campaigns, or funding programs.

Type:	STRING
Format:	<pre>project_1; project_2; project_3;; project_n</pre>
Entry:	Multiple fields separated by semicolons
Example:	FILE_ASSOCIATION =

# A4.3.6 FILE\_META\_VERSION

The Global Attribute **FILE\_META\_VERSION** is a single field character string defining the version of the metadata definitions used in the given file and the name of the tool used to generate the file.

Type:	STRING	
Format:	ddRddd; tool name (free format)	
Entry:	Two fields	
Example:	$FILE\_METAVERSION = 03R013; ASC2HDF ver.$	003R007

# A5 Variable attributes

Unlike the global attributes, the variable attributes refer specifically to one single variable. For each variable listed under DATA\_VARIABLES in section 4.2.7, there must be one section containing the metadata parameters described under Sections 5.1 and 5.2 below.

Variable Description Attributes	Section	Entry	Entry type	Req
VAR_NAME	5.1.1	Concatenated, underscore separated	Single entry	Х
VAR_DESCRIPTION	5.1.2	Variable description	Single entry	Х
VAR_NOTES	5.1.3	Variable notes/warnings	Single entry	0
VAR_DIMENSION	5.1.4	Number of dimensions that the dependent variables depend on	Single entry	x
VAR_SIZE	5.1.5	Number of nodes in each dimension	n semi-colon separated	Х
VAR_DEPEND	5.1.6	List of variables that the dimensions depend on	n semi-colon separated	х
VAR_DATA_TYPE	5.1.7	Numeric data type	Single entry	Х
VAR_UNITS	5.1.8	Variable units	Single entry	Х
VAR_SI_CONVERSION	5.1.9	Conversion factor; SI unit	3 semi-colon separated	Х
VAR_VALID_MIN	5.1.10	Valid minimum or detection limit	Single entry	Х
VAR_VALID_MAX	5.1.11	Valid maximum or saturation limit	Single entry	Х
VAR_MONOTONE	5.1.12	Describes the monotonicity of the variable (3 options)	Single entry	x
VAR_AVG_TYPE	5.1.13	Variable averaging technique used	Single entry	Х
VAR_FILL_VALUE	5.1.14	See section description	Single entry	Х
Variable Visualisation Attributes	Section	Entry	Entry type	Req
VIS_LABEL	5.2.1	Short string to facilitate the identification of the variable	Single entry	x
VIS_FORMAT	5.2.2	FORTRAN like format of the data	Single entry	Х
VIS_PLOT_TYPE	5.2.3	Plot type to display the variable	Single entry	Х
VIS_SCALE_TYPE	5.2.4	Plot scale type used to display the variable: scale type code; scale order code	2 semi-colon separated	x
VIS_SCALE_MIN	5.2.5	Scale display minimum	Single entry	Х
VIS_SCALE_MAX	5.2.6	Scale display maximum	Single entry	Х

Table 5:	Overview of the Variable Attributes.	
	'X' indicate entries and 'O' indicate optional entries.	

#### A5.1 Variable description attributes

#### A5.1.1 VAR\_NAME

The VAR\_NAME must be identical to one of the entries in section 4.2.7: DATA\_VARIABLES.

This entry consists of the variable identifier constructed using a variable name, the variable mode and the variable descriptor (not always relevant). See detailed description in section 4.2.7

Type:STRINGFormat:Refer to section DATA\_VARIABLESEntry:Up to 3 fields concatenated with an underscore characterExample:VAR\_NAME = O3.COLUMN\_VERTICAL.SOLAR

# A5.1.2 VAR\_DESCRIPTION

The Variable Attribute **VAR\_DESCRIPTION** is a verbose description of the variable. This is a free format string that must be provided by the data originator to clearly identify the variable's meaning (preferably inline, or by reference to some easily available document), thus making the data file self-explanatory.

Type:STRINGFormat:Free formatEntry:Single fieldExample:VAR\_DESCRIPTION = In-situ ozone partial pressure measured by<br/>ECC ozonesondes.

# A5.1.3 VAR\_NOTES

The optional Variable Attribute **VAR\_NOTES** is character string containing specific comments about the variable's data elements. Used by the data originator to convey any additional information pertinent to the variable.

Type:	STRING
Format:	Free format
Entry:	Single
Example:	VAR_NOTES =

# A5.1.4 VAR\_DIMENSION

The Variable Attribute **VAR\_DIMENSION** is the rank of the variable, defined as the number of independent dimensions required to identify one element of the data variable. If the dimension is given as 3, the VAR\_SIZE (see Section 5.1.5) requires 3 elements.

Type:	INTEGER between 1 and 8
Format:	Integer
Entry:	Single
Example:	VAR_DIMENSION $= 3$

# A5.1.5 VAR\_SIZE

The Variable Attribute VAR\_SIZE is a semicolon separated character string containing the specific dimensionalities of the variable. In the following example, the dependent variable is reported for four independent dimensions (time, x, y, z) in a grid of 10\*2\*3\*4 nodes. For a computed field, the VAR\_SIZE specifies the number of nodes in the 4D time-space. For a set of measured data and for space coordinates that depend on the time, the VAR\_SIZE is the number of data elements in the series. The total number of entries in VAR\_SIZE must be equal to VAR\_DIMENSION.

Type:	INTEGER(s)
Format:	Integer
Entry:	Semicolon separated, one number per dimension
Example:	VAR_SIZE= 10; 2; 3; 4

# A5.1.6 VAR\_DEPEND

The Variable Attribute **VAR\_DEPEND** is a list of semicolon-separated character strings that describes all independent variables on which the current variable depends. The number of independent variables listed must correspond to VAR\_DIMENSION, and the order in which the variables are listed must correspond exactly to the order in which their sizes are given in VAR\_SIZE.

# **ATTENTION**

Independent variables must have:VAR\_DEPEND = INDEPENDENT,Constants must have:VAR\_DEPEND = CONSTANT

Type:	STRING
Format:	Free format
Entry:	Semicolon separated, one name per dimension
Example:	VAR_DEPEND = DATETIME; LONGITUDE; LATITUDE;
-	ALTITUDE

#### A5.1.7 VAR\_DATA\_TYPE

The Variable Attribute VAR\_DATA\_TYPE specifies the type of the variable.

Type:	STRING
Options:	Refer to Table 5.1.7
Entry:	Single
Example:	VAR_DATA_TYPE = INTEGER

Table 5.1.7:	Variable	type	options.
--------------	----------	------	----------

DATA_VARIABLE_TYPE	Comment
REAL	16 bit floating point
DOUBLE	32 bit floating point
INTEGER	16bit integers
LONG	32 bit integers
STRING	character string

#### A5.1.8 VAR\_UNITS

The Variable Attribute VAR\_UNITS specifies the units in which the data elements are stored in the current data file. The prefix is optional (not needed when reporting in a base unit). While the prefix is concatenated with the unit, multiple units are separated by spaces. Powers of units (signed integer) are concatenated with the unit. No brackets are to be used.

# ATTENTION

#### Units are case sensitive.

The list of accepted units for VAR\_SI\_CONVERSION has been slightly expanded with respect to SI.

#### **NOTE**

Project protocols/templates may restrict this to only one allowed unit and scale for each variable.

Type:	STRING	
Options:	Combination of Tables 5.1.8a and	lb
Entry:	Case sensitive, single field	
Example 1:	$VAR\_UNITS = mPa$	for milli Pascal
Example 2:	$VAR\_UNITS = nm m-2$	for nanometre per square metre

VAR_UNITS (Base Unit Prefix)	Comment
Y	yotta
Z	zetta
E	exa
Р	peta
Т	tera
G	giga
М	mega
k	kilo
h	hecto
da	deka
d	deci
С	centi
m	milli
u	micro (u is used as a substitute for the greek letter \'mu\')
n	nano
р	pico
f	femto
а	atto
Z	zepto
у	yocto

Table 5.1.8a: Allowed SI prefix to be used in VAR\_UNITS in conjunction with<br/>the Units in Table 5.1.8b.

VAR_UNITS (Base Unit)	Comment	VAR_SI_CONVERSION	Flag
%	Percent or Relative Humidity	0; 0.01; DIMENSIONLESS	
A	ampere		base
С	coulomb	0;1; s A	base
cd	candela		base
d	day	0; 86400; s	base
deg	angular degree	0; 1.74533E-2; rad	base
degC	degree Celsius	273.15 ; 1 ; K	
DIMENSIONLESS	If dimensionless or no specific unit	0;1;DIMENSIONLESS	base
DU	dobson unit	0; 2.69E20; molec m-2	
g	gram		base
Gal	Galileo, cm s-2	0, 10-2, m s-2	base
h	hour	0; 3600; s	base
Hz	hertz	0; 1; s-1	base
J	joule	0; 1; m2 kg s-2	base
К	kelvin		base
L	liter	0; 10-3; m3	base
lm	lumen	0; 1; cd sr	base
lx	lux	0; 1; cd sr m-2	base
m	metre		base
min	minute	0; 60; s	base
MJD2000	Modified Julian Day 2000	0; 86400; s	base
mol	mole		base
molec	molecule	0; 1; molec	base
Ν	newton	0; 1; m kg s-2	base
NONE	Text entries only, otherwise use DIMENSIONLESS	NONE	
Pa	pascal	0; 1; kg m-1 s-2	base
photons		0; 1; photons	base
ppbv	parts per billion (volume)	0; 10-9; ppv	
ppmv	parts per million (volume)	0; 10-6; ppv	
pptv	parts per trillion (volume)	0; 10-12; ppv	
рру	parts per volume	0; 1; ppv	base
psu	practical salinity unit	??	base
rad	radian	0; 1; DIMENSIONLESS	base
S	second		base
sr	steradian	0; 1; DIMENSIONLESS	base
V	volt	0; 1; m2 kg s-3 A-1	base
W	watt	0; 1; m2 kg s-3	base

Table 5.1.8b: Allowed base units to be used in VAR\_UNITS.

# A5.1.9 VAR\_SI\_CONVERSION

The Variable Attribute **VAR\_SI\_CONVERSION** is the conversion factor between the units used for the given data element and the corresponding SI unit. If the measurement unit is identical to the SI unit, the conversion factor is 1 and the constant offset is 0.

In VAR\_SI\_CONVERION, unit divisions should be factored out to have the shortest possible units string. This means that VAR\_UNIT = nm m-2 shall have VAR\_SI\_CONVERSION = 0; 1.0E-9; m-1 This parameter is intended to facilitate calculations by automated tools, using different data files as input. For plot axis labelling, please refer to the VIS\_LABEL metadata variables in section 5.2.1.

# ATTENTION

For consistency in the prefixes in VAR\_UNITS, kilogram (kg) has been replaced by the gram (g) for consistency with the prefixes in VAR\_UNITS.

Type:	STRING
Format:	Offset; Conversion factor; SI unit
Entry:	Single field with 3 semi-colon separated entries
Example:	VAR_SI_CONVERSION = 0; 1.0E-3; Pa for mPa

# A5.1.10 VAR\_VALID\_MIN

The Variable Attribute VAR\_VALID\_MIN indicates the valid minimum or detection limit of the data element.

# ATTENTION

The number must be specified in the appropriate VAR\_UNITS reported in section 5.1.8.

Type:REAL/DOUBLE/INTEGER/LONGFormat:NumberEntry:SingleExample:VALID\_MIN = 10.0

# A5.1.11 VAR\_VALID\_MAX

The Variable Attribute VAR\_VALID\_MAX indicates the valid maximum or saturation limit of the data element.

# ATTENTION

The number must be specified in the appropriate VAR\_UNITS reported in section 5.1.8.

Type:	REAL/DOUBLE/INTEGER/LONG
Format:	Number
Entry:	Single
Example:	$VAR_VALID_MAX = 100$

# A5.1.12 VAR\_MONOTONE

The Variable Attribute **VAR\_MONOTONE** indicates if the data element increases or decreases monotonically with respect to DATETIME.

Type:	STRING
Options:	Refer to Table 5.1.12
Entry:	Single
Example:	VAR_MONOTONE = INCREASE

Table 5.1.12: VAR	_MONOTONE categories.
-------------------	-----------------------

VAR_MONOTONE	Comment
INCREASE	Increasing time series
DECREASE	Decreasing time series
FALSE	Neither monotonically increasing or decreasing

# A5.1.13 VAR\_AVG\_TYPE

The Variable Attribute **VAR\_AVG\_TYPE** is the averaging 'technique' used in generating the given data element.

Type:	STRING
Format:	Refer to Table 5.1.13
Entry:	Single
Example:	VAR_AVG_TYPE = STANDARD

VAR_AVG_TYPE (Applied Averaging Method)	Comment
ANGLE.COSINE	Cosine of the average of the arc-cosines of the values
ANGLE.DEGREES	Direction average over 360 deg (i.e., average of 5 and 355 is 0 instead of 180)
ANGLE.HOUR	Direction average over local times (hours) (i.e., average of 2 and 22 is 0 instead of 12)
ANGLE.RADIANS	Direction average over 2 pi
CLEAN	Procedure for computing the mean after eliminating all data above or below a certain standard deviation
DECIBEL	10 times the logarithm of the average of the anti-logarithms of the (values/10)
LOG	Logarithm of the average of the anti-logarithms of the values
NONE	No averaging used
RMS	Square root of the average of the squares of the values
WEIGHTED	
ZONAL.WEIGHTED	
GLOBAL.WEIGHTED	
STANDARD	Simple arithmetic mean

Table 5.1.13: VAR\_AVG\_TYPE Averaging techniques.

# A5.1.14 VAR\_FILL\_VALUE

#### **ATTENTION**

# Consideration must be given to the actual format of the VAR\_FILL\_VALUE to avoid erroneous formatting in section 5.2.2

Type:	REAL/DOUBLE/INTEGER/LONG/STRING	
Format:	Fixed entry	
Entry:	Single field	
Example1:	for a dataset range [-82.5428 : 4.2396]	
	$\dots$ the VAR_FILL_VALUE = -9999.0000	
Example2:	for a dataset range [-1.4E-1 : 2.6E1]	
	$\dots the VAR\_FILL VALUE = -9.0E3$	

# A5.2 Variable visualisation attributes

The following metadata entries are defined to facilitate the visualisation of the data content in tables or figures.

#### A5.2.1 VIS\_LABEL

The Variable Attribute **VIS\_LABEL** is a short (and concise) character string containing the variable name and unit used to label an axis or a table column.

# ATTENTION

# The unit must correspond to the appropriate VAR\_UNITS reported in section 5.1.8.

Type:STRINGFormat:Free format textEntry:Single fieldExample:VIS\_LABEL = O3 (ppm)

#### A5.2.2 VIS\_FORMAT

The Variable Attribute **VIS\_FORMAT** defines the output format of the data elements to the screen and/or to tables. The values must be chosen to ensure that the specification does not result in truncation of fill values (please refer to VAR\_FILL\_VALUE in section 5.1.14).

Type:	STRING
Format:	FORTRAN- <i>like</i> format (refer to Table 5.2.2).
Entry:	Single field
Example:	$VIS_FORMAT = F8.3$

<i>Table 5.2.2:</i>	Allowed FORTRAN like format types	for VIS_FORMAT.
---------------------	-----------------------------------	-----------------

VIS_FORMAT (Format Type Code)	Comment
Ad	Strings (STRING)
Fd.d	Floating point (REAL/DOUBLE)
Ed.d	Exponentials (REAL/DOUBLE/INTEGER/LONG)
ld	Integer (INTEGER/LONG)
ld.d	Integer with leading zeroes (INTEGER/LONG)

# A5.2.3 VIS\_PLOT\_TYPE

The Variable Attribute **VIS\_PLOT\_TYPE** defines the type of graph to be displayed when plotting the given variable.

Type:STRINGFormat:Refer to Table 5.2.3Entry:SingleExample:VIS\_PLOT\_TYPE = TIMESERIES

VIS_PLOT_TYPE (Plot Type Code)	Comment
XY	2D
XY.PROFILE	profile
XY.TIMESERIES	timeseries
XYZ	3D
XYZ.COLOUR	
XYZ.CONTOUR	
FALSE	None

Table 5.2.3:Available plot types for VIS\_PLOT\_TYPE.

# A5.2.4 VIS\_SCALE\_TYPE

The Variable Attribute **VIS\_SCALE\_TYPE** indicates the default scale type when plotting the data element.

Type:	STRING	
Options:	Scale type code; scale order code (refer to 7	Tables 5.2.4a and b)
Entry:	2 semicolon separated fields	
Example 1:	VIS_SCALE_TYPE = LOG; INCREASE	
Example 2:	VIS_SCALE_TYPE = FALSE; FALSE	if no suitable scale is
	available	

 Table 5.2.4a:
 Available scale type code options for plotting.

VIS_SCALE_TYPE (Scale Type Code)	Comment
LINEAR	Linear
LOG	Logarithm
FALSE	

Table 5.2.4b: Available scale order code options for plotting.

VIS_SCALE_TYPE (Scale Order Code)	Scale Order
INCREASE	Ascending order
DECREASE	Descending order
FALSE	

#### A5.2.5 VIS\_SCALE\_MIN

The Variable Attribute **VIS\_SCALE\_MIN** indicates the default scale minimum when plotting the data element. The number must be specified in the appropriate VAR\_UNITS.

Type:	REAL/DOUBLE/INTEGER/LONG
Format:	Number
Entry:	Single field
Example:	$VIS\_SCALE\_MIN = 0$

#### A5.2.6 VIS\_SCALE\_MAX

The Variable Attribute **VIS\_SCALE\_MAX** indicates the default scale maximum when plotting the data element. The number must be specified in the appropriate VAR\_UNITS.

Type:	REAL/DOUBLE/INTEGER/LONG
Format:	Number
Entry:	Single field
Example:	$VIS\_SCALE\_MAX = 100$

# A6 References

- Bojkov, B.R., Koopman, R.M. and De Mazière, M., "The Envisat Cal/Val Data Centre", presented at the *NDSC 2001 Symposium Celebrating 10 years of atmospheric research*. September 24-27, 2001, Arcachon, France.
- Bojkov, B.R., Mazière, M., Koopman, R.M., "Generic Metadata guidelines on atmospheric and oceanographic datasets for the Envisat Calibration and Validation Project", European Space Agency, ESRIN, Frascati, Italy (2002).
- De Mazière, M., "Final Report of the EC-COSE Project (contract ENV4-CT98-0750)", BIRA-IASB, Brussels, Belgium (2001).
- ESA, "Envisat Caring for the Earth", European Space Agency, Paris, France (2001a).
- ESA, European Space Agency Envisat Calibration and Validation Plan home page: http://envisat.esa.int/support-docs/index.html#calval
- ESA, "Second Envisat Rehearsal Campaign Guidelines Version 1.1", European Space Agency, Noordwijk, The Netherlands (2001b).
- ISO, "Representation of Dates and Ti`mes", ISO 8106:1988, International Organization for Standardization (ISO), Geneva, Switzerland (1988).
- ISO, "Codes for the representation of names of countries and their subdivisions --Part 1: Country codes", <u>ISO 3166-1:1997</u>, International Organization for Standardization (ISO), Geneva, Switzerland (1997).

NCSA, National Center for Supercomputing Applications – *HDF 4 home page*: <u>http://hdf.ncsa.uiuc.edu/hdf4.html</u>



# **Norwegian Institute for Air Research (NILU)** P.O. Box 100, N-2027 Kjeller, Norway

SIGN. er Manual , Sam-Erik Walker, Sjur Bjørndalsæter, and Paltiel and Bjørn Gloslie	NILU PROJECT	l Fahre Vik NO. 03045 DN * A			
er Manual , Sam-Erik Walker, Sjur Bjørndalsæter,	100 PROJECT LEAD Aasmund NILU PROJECT O-14 CLASSIFICATIO	NOK 150 ER 1 Fahre Vik NO. 03045 DN * A			
, Sam-Erik Walker, Sjur Bjørndalsæter,	PROJECT LEAD Aasmund NILU PROJECT O-1 CLASSIFICATIC	ER 1 Fahre Vik NO. 03045 DN * A			
, Sam-Erik Walker, Sjur Bjørndalsæter,	Aasmund NILU PROJECT O-10 CLASSIFICATIO	l Fahre Vik NO. 03045 DN * A			
, Sam-Erik Walker, Sjur Bjørndalsæter,	NILU PROJECT	NO. 03045 DN * A			
	O-14 CLASSIFICATIC	03045 DN * A			
	CLASSIFICATIC	DN * A			
	CONTRACT REF	A			
	CONTRACT REP				
		7			
		•			
	ESRIN Contract	No. 18525/04/I-OL			
European Space Agency, ESA ABSTRACT The current document gives an introduction to the functionality of the ESA Campaign Data Base (CDB) and furthermore provides detailed information on metadata definitions and standards. The document contains sections for data users, data providers and campaign data managers, and provides hints on how to best use the data centre.					
SA Campaign Database (CDB) brukerma	anual				
Campaign	Dat	abase			
jonaliteten til CDB databasen som NILU lefinisjoner og standarder brukt i systemet a og for data administratorer og gir råd or ified (can be ordered from NILU)	driver for ESA og i t. Dokumentet har av	nneholder dessuten vsnitt for rene			
	nation on metadata definitions and standa mpaign data managers, and provides hint ESA Campaign Database (CDB) brukerma Campaign	Anation on metadata definitions and standards. The document of mpaign data managers, and provides hints on how to best use ESA Campaign Database (CDB) brukermanual Campaign Database (CDB) brukermanual Campaign Database of the second standards			